

Figure: 7.10.1

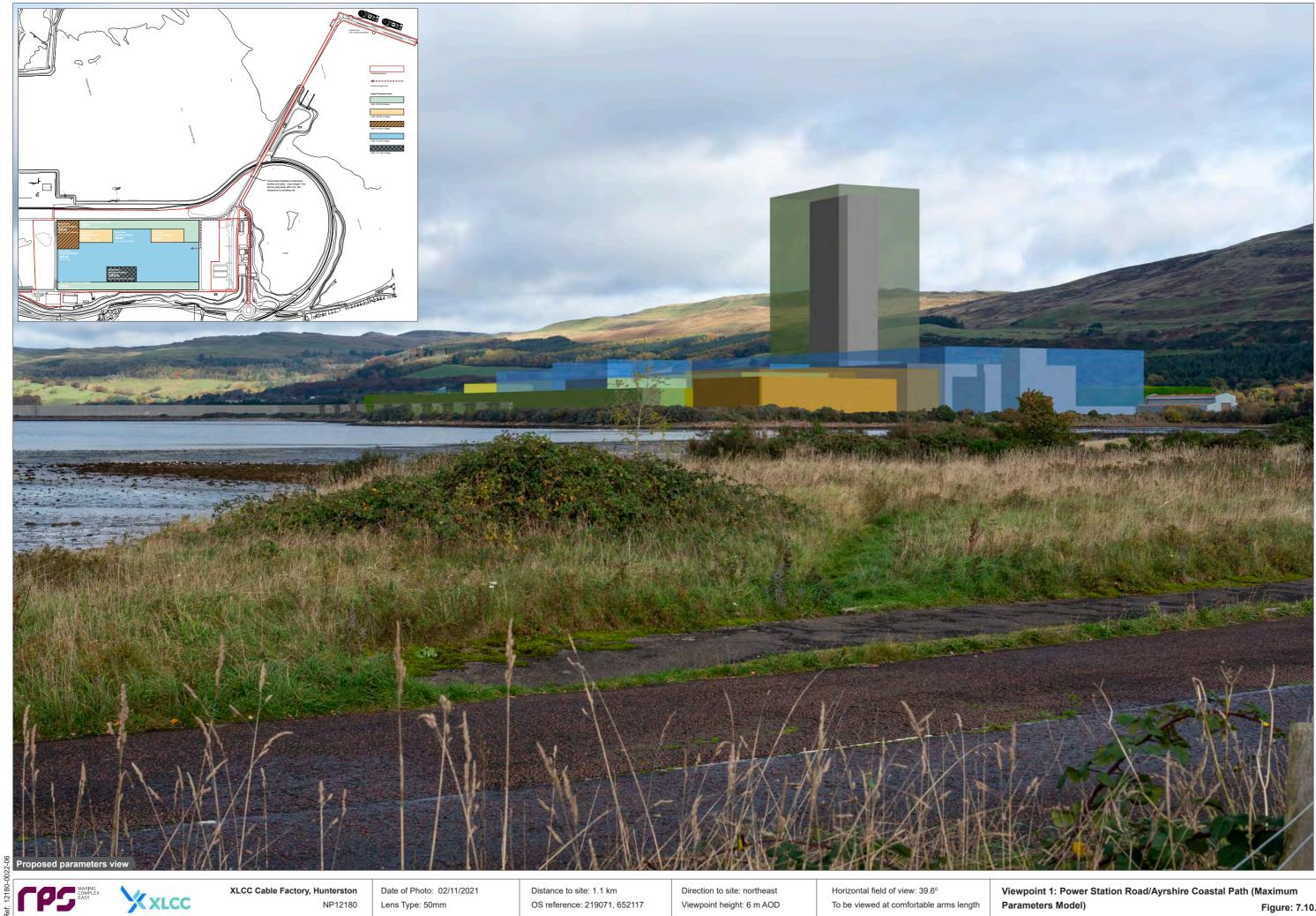





Figure: 7.10.3









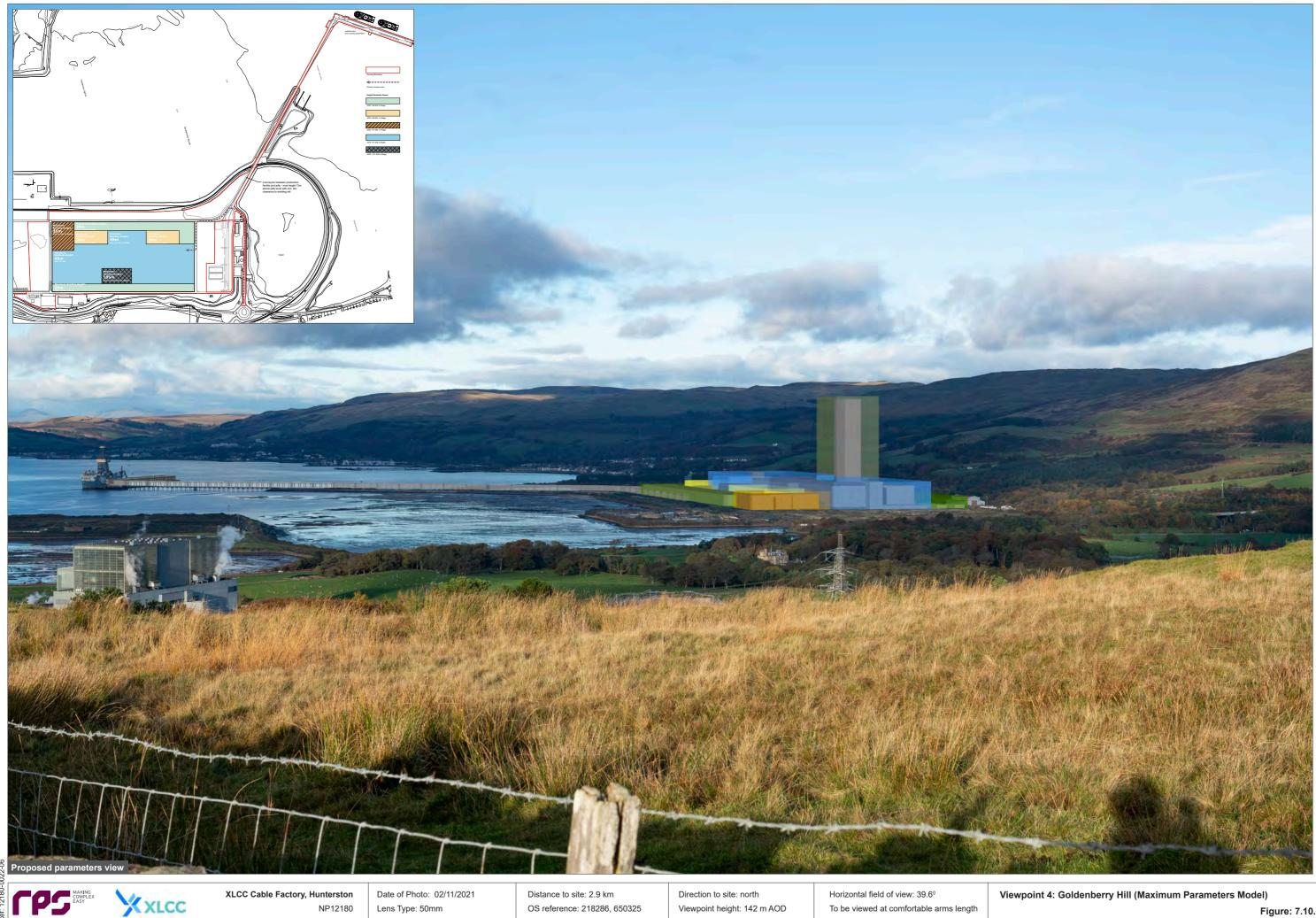


Figure: 7.10.8


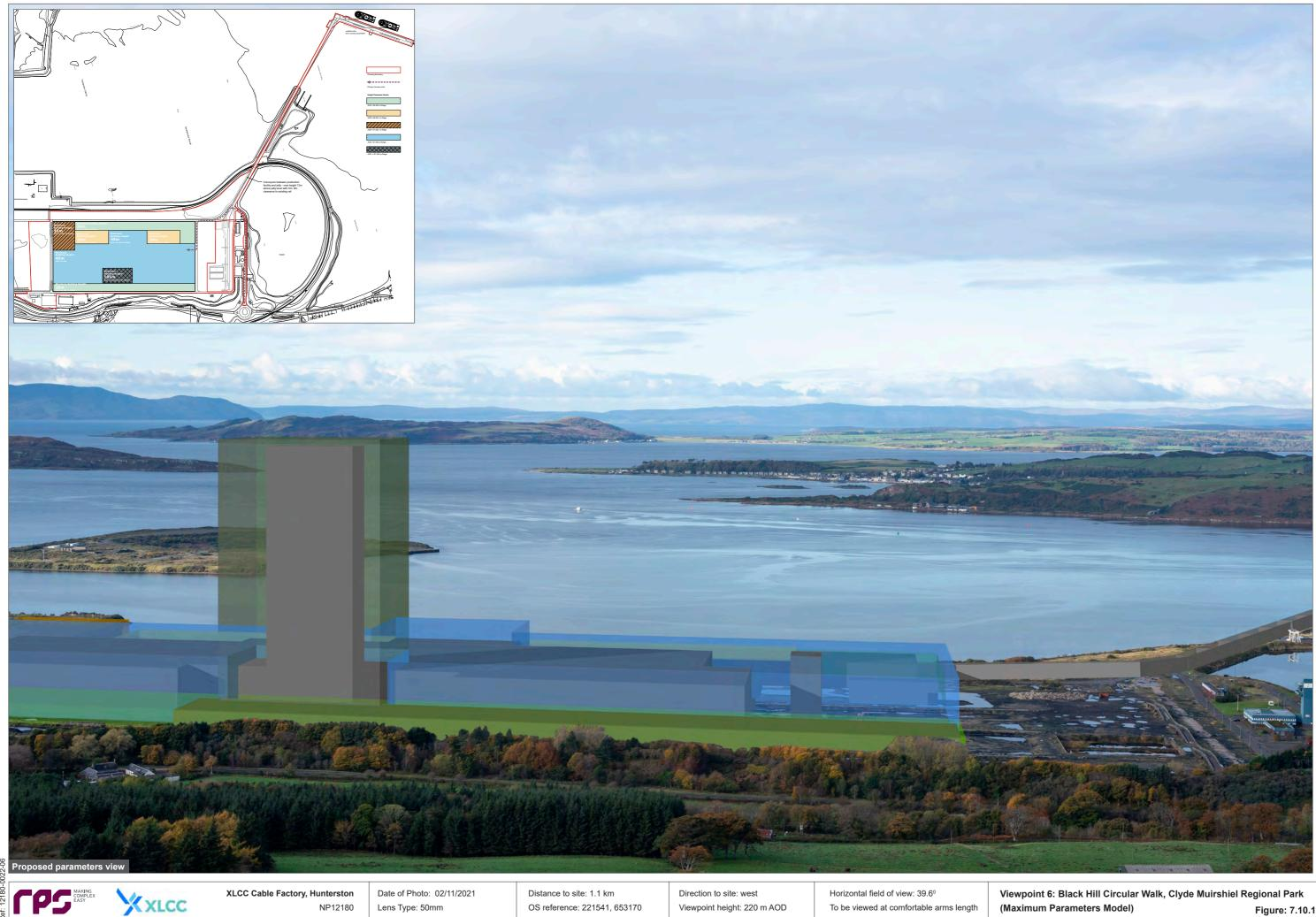




Figure: 7.10.10



Figure: 7.10.11



(Maximum Parameters Model) Figure: 7.10.12





Figure: 7.10.14





Figure: 7.10.16



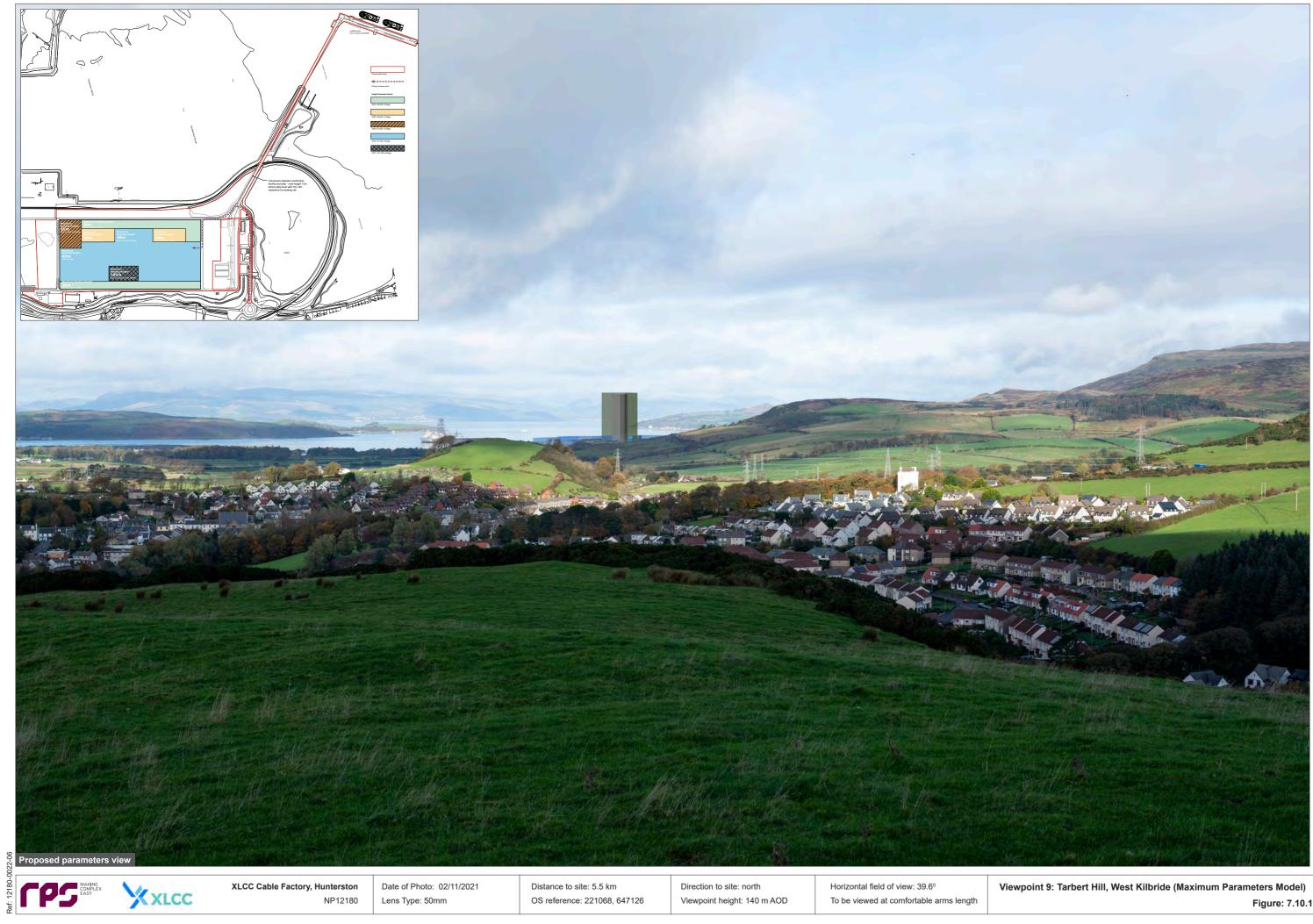


Figure: 7.10.18






Figure: 7.10.20



Model) Figure: 7.10.21



Parameters Model) Figure: 7.10.22







Figure: 7.10.24



Figure: 7.10.25





Lens Type: 50mm

OS reference: 217454,654313

Viewpoint height: 6 m AOD

To be viewed at comfortable arms length

Parameters Model) Figure: 7.10.26



Figure: 7.10.27







Direction to site: east Viewpoint height: 5 m AOD Horizontal field of view: 39.6° To be viewed at comfortable arms length


Viewpoint 15: Great Cumbrae Island, Millport town centre (Mass Model) Figure: 7.10.29






Date of Photo: 02/11/2021 Lens Type: 50mm Distance to site: 3.2 km OS reference: 216084, 654810 Direction to site: east Viewpoint height: 5 m AOD Horizontal field of view: 39.6° To be viewed at comfortable arms length Viewpoint 15: Great Cumbrae Island, Millport town centre (Maximum Parameters Model) Figure: 7.10.30





Model) Figure: 7.10.32









Figure: 7.10.35





OS reference: 211401, 653225


Viewpoint height: 10 m AOD

To be viewed at comfortable arms length

NP12180

Lens Type: 50mm

Viewpoint 19: Isle of Bute, West Island Way, Area of Panoramic Quality (Mass Model) Figure: 7.10.37



OS reference: 211401, 653225

Viewpoint height: 10 m AOD

To be viewed at comfortable arms length

NP12180

Lens Type: 50mm

Viewpoint 19: Isle of Bute, West Island Way, Area of Panoramic Quality (Maximum Parameters Model) Figure: 7.10.38



OS reference: 209877, 655700

Viewpoint height: 4 m AOD

NP12180

Lens Type: 50mm

Horizontal field of view: 39.6° To be viewed at comfortable arms length Viewpoint 20: Isle of Bute, Kilchattan Bay, Area of Panoramic Quality (Mass Model) Figure: 7.10.39



OS reference: 209877, 655700

XXLCC

NP12180

Lens Type: 50mm

Direction to site: east Viewpoint height: 4 m AOD Horizontal field of view: 39.6° To be viewed at comfortable arms length Viewpoint 20: Isle of Bute, Kilchattan Bay, Area of Panoramic Quality (Maximum Parameters Model) Figure: 7.10.40







Figure: 7.10.41










Figure: 7.10.45





Figure: 7.10.47



Figure: 7.10.48





Figure: 7.10.49



Figure: 7.10.50




Lens Type: 50mm

NP12180

OS reference: 199141, 641537

Direction to site: northeast Viewpoint height: 868 m AOD Horizontal field of view: 39.6° To be viewed at comfortable arms length

Viewpoint 26: Goat Fell, Isle of Arran National Scenic Area/ Wild Land Area (Mass Model) Figure: 7.10.51



NP12180

Lens Type: 50mm

Distance to site: 23.6 km OS reference: 199141, 641537 Direction to site: northeast Viewpoint height: 868 m AOD Horizontal field of view: 39.6° To be viewed at comfortable arms length Viewpoint 26: Goat Fell, Isle of Arran National Scenic Area/ Wild Land Area (Maximum Parameters Model) Figure: 7.10.52



Figure: 7.10.53



Parameters Model) Figure: 7.10.54



XLCC Cable Factory, Hunterston NP12180

XXLCC

IunterstonDate of Photo: 04/12/2021NP12180Lens Type: 50mm

Distance to site: 20.8 km OS reference: 198974, 650021 Direction to site: east Viewpoint height: 5 m AOD Horizontal field of view: 39.6° To be viewed at comfortable arms length Viewpoint 28: Millstone Point on the Arran Coastal Way, National Scenic Area (Mass Model) Figure: 7.10.55



OS reference: 198974, 650021

Viewpoint height: 5 m AOD

To be viewed at comfortable arms length

NP12180

Lens Type: 50mm

Viewpoint 28: Millstone Point on the Arran Coastal Way, National Scenic Area (Maximum Parameters Model) Figure: 7.10.56

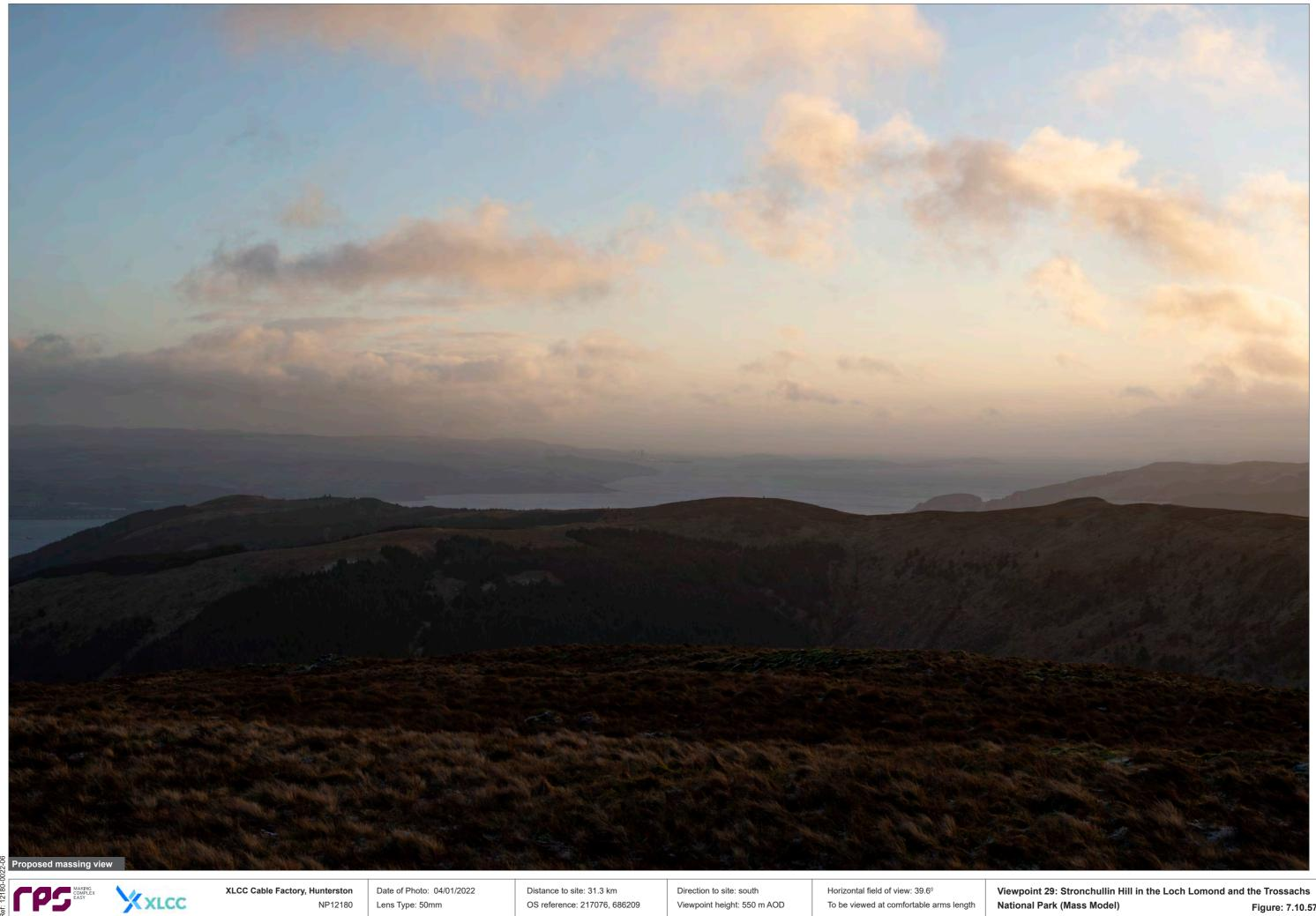


Figure: 7.10.57

