




Appendix 6.1: Cultural Heritage Baseline Desk Based Assessment (DBA)





Document status					
Version	Purpose of document	Authored by	Reviewed by	Approved by	Review date
1	Draft	RJC	MF	MB	20/01/22

Approval for issue

Myk Flitcroft BA MSc MCIfA

M. L. A. H.M.

20 January 2022

The report has been prepared for the exclusive use and benefit of our client and solely for the purpose for which it is provided. Unless otherwise agreed in writing by RPS Group Plc, any of its subsidiaries, or a related entity (collectively 'RPS') no part of this report should be reproduced, distributed or communicated to any third party. RPS does not accept any liability if this report is used for an alternative purpose from which it is intended, nor to any third party in respect of this report. The report does not account for any changes relating to the subject matter of the report, or any legislative or regulatory changes that have occurred since the report was produced and that may affect the report.

The report has been prepared using the information provided to RPS by its client, or others on behalf of its client. To the fullest extent permitted by law, RPS shall not be liable for any loss or damage suffered by the client arising from fraud, misrepresentation, withholding of information material relevant to the report or required by RPS, or other default relating to such information, whether on the client's part or that of the other information sources, unless such fraud, misrepresentation, withholding or such other default is evident to RPS without further enquiry. It is expressly stated that no independent verification of any documents or information supplied by the client or others on behalf of the client has been made. The report shall be used for general information only.

Prepared by:

RPS

Richard Conolly MA(Hons) MCIfA

Prepared for:

XLCC

David Kelly UK Development Manager

Kingfisher House, Radford Way, Billericay, Essex, CM12 0EQ

T 07907813786



Contents

1	INTRODUCTION	1
2	PLANNING BACKGROUND AND DEVELOPMENT PLAN FRAMEWORK Legislation National Planning Policy Local Planning Policy Guidance	2 2 3
3	GEOLOGY AND TOPOGRAPHY Geology Topography	5 5
4	ARCHAEOLOGICAL AND HISTORICAL BACKGROUND WITH ASSESSMENT OF SIGNIFICANCE Timescales used in this report Introduction Designated Heritage Assets Previously Recorded Assets Previous Archaeological Work Prehistoric Early Medieval, Medieval, Post-Medieval and Modern	6 6 7 7 7 8
	Palaeoenvironmental Assessment of Significance (Non-Designated Assets)	
5	SITE CONDITIONS, THE PROJECT & REVIEW OF POTENTIAL DEVELOPMENT IMPACTS ON ARCHAEOLOGICAL ASSETS	11
6	SUMMARY AND CONCLUSIONS	15

Tables

Table 4-1: Prehistoric	6
Table 4-2: Historic	6

Figures

Figure 1 Site Location	18
Figure 2 Designated Heritage Assets	19
Figure 3 HER Entries	
Figure 4 Superficial Geology	21

Annexes

Annex A Scheduled Monuments Annex B Listed Buildings Annex C WoSAS HER Entries Annex D Historic Mapping



1 INTRODUCTION

- 1.1 This report has been prepared by Richard Conolly MA(Hons) MCIfA of RPS on behalf of XLCC.
- 1.2 The subject of this baseline assessment, henceforth referred to as the Project site, is located on land west of the A78, approximately 4 km to the south of Largs, North Ayrshire (Figure 1, site centre NGR 220170 653270). It takes in approximately 50 ha of the former Hunterston Ore Terminal. It is proposed to develop the Project site as a cable factory (henceforth the Project).
- 1.3 This assessment has been prepared in accordance with relevant policy and guidance and considers the potential effects of the Project upon heritage assets, both during the construction and operation of the Project. It draws upon the following data sources:
 - Historic Environment Scotland designations downloads;
 - National Record of the Historic Environment (NRHE);
 - West of Scotland Archaeology Service (WoSAS) Historic Environment Record (HER);
 - Maps held by the National Library of Scotland;
 - Scottish Government LiDAR data;
 - Satellite imagery; and
 - Readily available published sources, including geotechnical data.
- 1.4 The desk-based work was augmented and verified through a site visit. Aerial photographs held by the National Collection of Aerial Photographs (NCAP) were not examined. These have been examined previously for at least two projects in and around the Project site and regardless were not available for re-consultation at the time of writing owing to Covid-19.
- 1.5 The study provides an assessment of the archaeological potential of the site and the significance of heritage assets within and around the Project site, providing the baseline for the Cultural Heritage Impact Assessment presented in the Environmental Impact Assessment Report (EIAR).



2 PLANNING BACKGROUND AND DEVELOPMENT PLAN FRAMEWORK

Legislation

2.1 The Ancient Monuments and Archaeological Areas Act 1979 and the Planning (Listed Buildings and Conservation Areas) (Scotland) Act 1997 provide the legislative basis for the protection of the historic environment. These were amended by the Historic Environment (Amendment) (Scotland) Act 2011.

National Planning Policy

- 2.2 Scottish Planning Policy (SPP; June 2014) provides national policy for dealing with the historic environment in the planning process in paragraphs 135-151. SPP stresses that the planning system should promote the care and protection of the historic environment and that change should be sensitively managed to avoid or minimise adverse impacts on assets. Additional policy in relation to the historic environment is provided in Historic Environment Policy for Scotland (HEPS, 2019) and a strategy has been set out in 'Our Place in Time - the Historic Environment Strategy for Scotland' (2014).
- 2.3 In July 2011, the government published the Planning Advice Note PAN 2/2011: Planning and Archaeology. It provides advice and technical information alongside SPP, HESPS and the Managing Change in the Historic Environment Guidance Notes, which together set out the Scottish Ministers' policies and guidance for planning and the historic environment.
- 2.4 Sections 4-9 of the PAN, entitled Archaeology and Planning provides guidance for planning authorities, property owners, developers and others on the policy of the Scottish Government relating to archaeological sites and monuments. Overall, the guidance can be summarised:
 - Policy is to protect and preserve sites and monuments and their settings in situ where feasible. Where this is not possible planning authorities should consider applying conditions to consents to ensure that an appropriate level of excavation, recording, analysis, publication and archiving is carried out before and/or during development.
 - In consideration of applications, planning authorities should take into account the relative importance of archaeological sites. Not all sites and monuments are of equal importance. In determining planning applications that may impact on archaeological features or their setting, planning authorities may balance the benefits of development against the importance of archaeological features.
- 2.5 Section 12 of the PAN notes that when determining a planning application the desirability of preserving a monument (whether scheduled or not) and its setting is a material consideration. It reiterates that preservation in situ should be the objective but where not possible an alternative approach is recording and/or excavation followed by analysis and publication of the results.
- 2.6 Sections 13 and 14 note that prospective developers should undertake assessment to determine whether a property or area contains, or is likely to contain, archaeological remains as part of their pre-planning application research into development potential. Where it is known, or there is good reason to believe, that significant remains exist developers should be open to modifying their plans in order to preserve remains.
- 2.7 Section 17 notes that in many cases a desk-based assessment (this document) may be sufficient to allow authorities to make a planning decision. Where the judgement of the authority's archaeological advisor indicates that significant remains may exist, it is reasonable for the planning authority to request an archaeological evaluation before the application is determined. The PAN directs that *"Planning authorities should require only the information necessary for them to make*



an informed decision on the proposal, and this should be proportionate to the importance of the potential resource." Section 19 notes that "developers should supply the results of desk-based assessments and evaluations as part of their planning applications."

Local Planning Policy

2.8 Local planning policy is provided in North Ayrshire's Adopted Local Development Plan (adopted 2019). This contains the following policies relating to the historic environment:

Policy 9: Preserving and Enhancing our Conservation Areas

Development within or adjacent to a Conservation Area, that preserves or enhances its character and appearance, and is consistent with any relevant Conservation Area Appraisal or Management Plan, will be supported providing it can be demonstrated that it retains appropriate scale, proportion, siting, massing, design, and use of materials whilst not inhibiting high quality innovative design.

There is a presumption against the demolition of unlisted buildings that contribute positively towards the character and appearance of a Conservation Area[...]

Policy 10: Listed Buildings

We will support proposals for the re-use and restoration of a Listed Building where the special architectural or historical interest of the building is preserved and enhanced. This can include the restoration of original features which have previously been lost due to development or demolition. The layout, design, materials, scale, siting and use of any development affecting a Listed Building or its setting should be appropriate to the character and appearance of the listed building.

Enabling development may be acceptable where [...]

There is a presumption against the demolition of Listed Buildings and will only be supported in the following exceptional circumstances:

i) The building is not of special interest; or

ii) The building is incapable of repair and reuse through the submission and verification of a thorough structural condition report produced by a qualified structural engineer; or

iii) The repair of the building is not economically viable and it has been marketed at a price reflecting its location and condition to potential restoring purchasers for a reasonable period; or

iv) The demolition of the building is essential to delivering significant benefits to the wider community economically, socially or environmentally.

Policy 11: Historic Gardens and Designed Landscapes

We will promote the development of Landscape Management Plans that seek to prioritise the preservation and enhancement of our Historic Gardens and Designed Landscapes by supporting applications for the Landscape Management Plan Grants Scheme (or similar) to ensure that these important assets are managed appropriately.



We will only support development proposals affecting Historic Gardens and Designed Landscapes and their setting when they are in line with Landscape Management Plans or otherwise preserves and enhances their importance. Development proposals should also seek to preserve important vistas to, from or within the Historic Garden and Designed Landscape.

Policy 12: Scheduled Monuments

Where there is potential for a proposed development to have an adverse effect on a scheduled monument or on the integrity of its setting, permission should only be granted where there are exceptional circumstances. Development proposals directly affecting Scheduled Monuments will require Scheduled Monument Consent from Historic Environment Scotland.

Policy 13: Non-designated Archaeological Sites and Monuments

We will only support development where it respects the integrity of our archaeological landscape. Archaeological sites and monuments should be preserved in situ wherever possible. Development proposals that do not preserve archaeological sites and monuments in situ will not be supported unless there is an overwhelming social, economic or environmental reason. In such situations, developers will be required to undertake appropriate excavation, recording, analysis, publication and archiving of the finds before and/or during development.

Guidance

- 2.9 Guidance on Cultural Heritage Impact Assessment in the context of EIA is provided in Appendix 1 of the *Environmental Impact Assessment Handbook* (SNH & HES 2018). The document underlines the need for assessment to be proportionate and to focus on the potentially significant effects of a proposal, in line with the EIA Regulations, whilst Appendix 1 establishes that the basis for cultural heritage impact assessment is an appropriate understanding of assets' cultural significance. The approach adopted in this baseline is informed by this guidance.
- 2.10 *Managing Change in the Historic Environment: Setting* (HES 2016) defines setting as "*the way the surroundings of a historic asset or place contribute to how it is understood, appreciated and experienced.*" This definition has been applied throughout this assessment and the conclusions that are drawn. The guidance provides a framework for assessment comprising three steps:
 - Stage 1: identify the historic assets that might be affected by the proposed development
 - Stage 2: define and analyse the setting by establishing how the surroundings contribute to the ways in which the historic asset or place is understood, appreciated and experienced
 - Stage 3: evaluate the potential impact of the proposed changes on the setting, and the extent to which any negative impacts can be mitigated
- 2.11 This document identifies assets that might be affected using a Zone of Theoretical Visibility (ZTV) and represents Stage 1 of this process.



3 GEOLOGY AND TOPOGRAPHY

Geology

- 3.1 The Project site takes in an area of reclaimed land. The underlying geology comprises sandstone of the Kelly Burn formation (www.bgs.ac.uk). Superficial deposits comprise marine beach deposits of sand and gravel in the northern part of the Project site and raised marine deposits of Holocene age comprising clay silt sand and gravel. The marine beach deposits broadly mark the former extent of Fence Bay and are a part of the wider Southannan Sands.
- 3.2 The BGS maps made ground across the beach deposits. However, it is evident that the made ground extends across the main body of the Project site; test pits immediately to the south of the Project site recorded made modern made ground ranging in thickness between 0.35 and 1.1 m (EnviroCentre 2009).
- 3.3 Boreholes were sunk in the 1970s across the Project site and adjacent areas prior to development of the Ore Terminal. Around the south-eastern part of the Project site, two (BH NS25SW31 & 32, Figure 4) recorded peat deposits and one recorded silty clay with organic matter (NS25SW67) overlying the raised marine deposits. The base of the peat lay at 5.95 m AOD. This is above the current ground level. The peat has therefore been removed.

Topography

- 3.4 The Project site lies at approximately between 5 and 6 m AOD. It is flat, having been occupied by an Ore Terminal since the 1970s. It lies at the edge of the raised marine deposits that form a narrow strip of near flat ground along this part of North Ayrshire's coast. The land rises quite steeply to the east of this strip to Black Hill (220 m AOD) and Kaim Hill (387 m AOD).
- 3.5 Comparing pre-development geotechnical information with a current topographic survey, it can be seen that current ground levels are substantially different from those pre-development. In the reclaimed area levels were raised by 4-5 m, whilst in the remainder of the Project site ground levels appear to have been reduced by around 3 m.
- 3.6 Prior to reclamation, the Glen Burn (sometimes referred to as Fencefoot Burn) issued into the Fence Bay in the southern part of the Project site. An unnamed watercourse issues into the bay just to the north of the Project site.



4 ARCHAEOLOGICAL AND HISTORICAL BACKGROUND WITH ASSESSMENT OF SIGNIFICANCE

Timescales used in this report

Table 4-1: Prehistoric

Palaeolithic	450,000 -	10,000 BC
Mesolithic	10,000 -	4,000 BC
Neolithic	4,000 -	1,800 BC
Bronze Age	1,800 -	600 BC
Iron Age/Roman Iron Age	600 -	AD 410

Table 4-2: Historic

Early Medieval	AD 410 -	1100
Medieval	AD 1100 -	1560
Post Medieval	AD 1560 -	1745
Modern	AD 1745 -	Present

Introduction

- 4.1 This section of this report reviews the available archaeological evidence for the Project site and the archaeological/historical background of the general area, and, in accordance with Scottish Planning Policy, considers the potential for any as yet to be discovered archaeological evidence on the Project site.
- 4.2 What follows comprises a review of designated heritage assets recorded by Historic Environment Scotland (HES) within 5 km of the Project site and known archaeological assets recorded by WoSAS HER within 1 km (Figures 2-3), together with cartographic evidence from the 16th century to the present day. This desk-based work was supported by a site visit. A 1 km study area is the standard study area for rural areas, as it takes in sufficient area to provide a representative picture of recorded archaeology in the area without including large numbers of records of no relevance to the archaeology of the Project site. However, given the height of the Project, designated heritage assets have been identified for a wider area, in order to inform the identification of potential setting effects. These have been considered with reference to the Zone of Theoretical Visibility (ZTV) that takes into the account the screening effect of large forestry and the built form (Figure 2).
- 4.3 Section 5 of this Report considers the Project site conditions and identifies those assets that will be taken through to the assessment.

Designated Heritage Assets

- 4.4 There are no designated heritage assets within the Project site.
- 4.5 There are 10 Scheduled Monuments within the 5 km study area (Figure 2, Annex A). These comprise:
 - Southannan Mansionhouse, Fairlie (SM333);
 - Castle Hill, earthwork SSE of Glenside (SM3305);
 - Haylie House, chambered cairn (SM2482);
 - Little Cumbrae Castle (SM2195);



- Bushglen Mount, ENE of Bushglen (SM3336);
- Castle Knowe, motte (SM3694);
- Castle Hill, fort (SM10390);
- Auld Hill, fort, Portencross (SM2175);
- Fairlie Castle (SM317); and
- Portencross Castle (SM327).
- 4.6 Just outside the 5 km study area, is the scheduled Little Cumbrae Old Lighthouse (SM418).

4.7 There are 137 Listed Buildings in the 5km study area (Figure 2). These comprise 11 Category A, 59 Category B and 67 Category C (Annex B). The Category A Listed Buildings comprise:

- Law Castle (LB14279)
- Sundial, Kirktonhall (LB14309)
- Hunterston Castle (LB14313)
- Bath Street, Clark Memorial Church and gatepiers (LB37152)
- Greenock Road Brooksby Convalescent Home and gatepiers (LB37165)
- Skelmorlie Aisle and cemetery wall and gate piers (LB37198)
- Skelmorlie Aisle, Brisbane Aisle (LB37199)
- Episcopal Cathedral with collegiate buildings and cloister (LB37824)
- Kelburn Castle, including walled courtyard with gatepiers to north and adjoining garden walls to northwest, Kelburn Castle Estate, Fairlie (LB7294)
- Monument to John, 3rd Earl of Glasgow, Kelburn Castle Estate, Fairlie (LB7295)
- Sundial to west of Kelburn Castle, Kelburn Castle Estate, Fairlie (LB7298)
- 4.8 There is one Inventory Garden or Designed Landscape (IGDL) in the study area: Kelburn Castle.
- 4.9 There is one Conservation Area in the study area: Millport.

Previously Recorded Assets

4.10 WoSAS HER holds one entry for the Project site (Figure 3). This is for the late 20th century Hunterston Ore Terminal (WoSAS 13455). There are 19 entries for the 1 km study area (Annex C). These are discussed below where relevant to the assessment of archaeological potential.

Previous Archaeological Work

4.11 No archaeological fieldwork has been undertaken in the Project site. Limited intrusive work has been undertaken in the 1 km study area (Figure 3) and the scale and location of this work means that the results have little relevance in the current context.

Prehistoric

- 4.12 There is little recorded evidence of Prehistoric activity in the 1 km study area. This is likely to be the result of visibility and the limited previous archaeological fieldwork, rather than an actual absence of activity.
- 4.13 The HER holds the following entries for the 1 km study area relating to the Prehistoric period:
 - Cup-markings WoSAS (WoSAS 5804 & 13268)



- A cremation burial (WoSAS 5805)
- A find of flint (WoSAS 5236)
- 4.14 In addition, there is evidence of Roman activity that is not recorded in the HER. In 1969, two rims of second century AD Roman ring-necked flagons were found on mudflats near the mouth of the Poteath Burn (Wessex Archaeology 2014, 21). The exact findspot is not known, but this is approximately 600 m to the south of the Project site.
- 4.15 In early prehistory, Relative Sea Level (RSL) in the Firth of Clyde was up to 5 m higher than at present (Shennan et al., Figure 7). Consequently, the entire Project site is likely to have lain in the intertidal zone at this time and hence seen very little activity.
- 4.16 RSL rose between 8000 BC and 5000 BC to a peak of around +8 m. There is very limited data on the rate of fall and models vary; it is possible that the rate of fall since 5000 BC has not been constant and that there were periods when sea level rose:

One interpretation of its chronology is for this high relative sea level to have been maintained to the BC/AD boundary (Smith et al 2000). Such a high sea level might have made the Firths wider and more forbidding obstacles. Nevertheless, radiocarbon controls on this event in central Scotland suggest that sea level had fallen by 1500 cal BC (Boyd 1986), but may have been interrupted, rather than a smooth transition, because a number of lower shorelines are recorded (Smith 1968; Rose 2003). An absence of securely radiocarbon-dated controls on these later events makes us reliant on generalized sea level curves.

(Tipping & Tisdall 2005, 443)

- 4.17 Some models suggest that RSL was around +2 m by the Roman period (Wessex Archaeology 2014, 22). Broadly, it appears likely that the Project site remained in the intertidal zone throughout prehistory, but at times may have had a more marshland character.
- 4.18 The flint and Roman pottery recorded within the study area were found on the intertidal mudflats. The flint is likely to reflect low intensity use of the area for activity such as hunting or fishing. It has been posited that the Roman pottery may relate to the sands being used as a stopping off point for Roman supply ships serving the Antonine Wall. This would not necessarily involve the presence of any substantial infrastructure, as the ships may have simply been beached overnight (Wessex Archaeology 2014, 21). There is no evidence to suggest an established military presence in the area. The same study concluded that a small harbour (WoSAS 5233) approximately 2 km to the west of the Project site, which had been interpreted previously as being possibly Roman, was in fact highly unlikely to be earlier than post-Medieval.
- 4.19 It is concluded that the Project site has low potential in respect of the Prehistoric period as it lay in the intertidal zone and hence was unsuitable for agriculture and settlement, but may have seen some low intensity activity such as hunting, fishing and the mooring of boats. This potential will have been removed by the construction of the stockyard that currently occupies the Project site (see below).

Early Medieval, Medieval, Post-Medieval and Modern

- 4.20 The WoSAS HER holds no entries definitely relating to the Early Medieval period for the 1 km study area. It is probable that the Project site lay in the intertidal zone during this period and continued to see only low intensity activity.
- 4.21 A number of features have been recorded on Hunterston Sands, approximately 2km to the west of the Project site (Wessex Archaeology 2014). The dating and interpretation of these is uncertain, but timber elements have been dated to the 13th century. These timber elements may represent an early structure overlain by later, linear stone structures or form an integral part of them. Suggested



functions include 'coastal defensive structures, land reclamation, potentially dismantled maritime beacon.' They are not thought to represent fish traps. Whilst these structures indicate some activity on the sands during the Medieval and later periods they can be taken to indicate that there is a low potential for similar remains within the Project site. They are visible on aerial photographs taken prior to the construction of the ore terminal that were examined as part of the Coalie project (Wessex Archaeology 2014) and previous studies for development in the area (Headland 2010). No such features were recorded within the Project site.

- 4.22 Gordon's map¹ (1654) shows Fence Bay (*The Fonse*) with the wooded enclosed policies of Southannan extending along its eastern shore from Burnfoot (*Bernfoot*) to Glen Burn (not named). To the south of Fence Bay, between it and the Poteath Burn, two settlements are shown. These are annotated *Hoom* and *Harthcraig*. These cannot be placed with any certainty. *Hoom* does not appear on any subsequent maps. *Harthcraig* appears on Roy's map, but in a very different location. It is possible that they lay within the Project site.
- 4.23 The location of the Project site is readily identifiable on Roy's map (1747-52). Although produced some time after the Medieval period, this map provides a good indication of settlement and land use patterns in the Medieval period. It shows the intertidal area of Fence Bay bisected by the Glen Burn². The area to the south of the bay is depicted as cultivated. The shape of the southern side of Fence Bay, between the Glen Burn and Black Rock, is quite different from that shown on the First Edition Ordnance Survey map (1857 & 1869). Roy's map shows a very natural concave form, whereas the Ordnance Survey shows an unnatural convex form, suggesting that an area of ground was reclaimed in the late 18th/early 19th century.
- 4.24 The First Edition Ordnance Survey depicts the Project site as comprising land in the intertidal zone and nine regular enclosed fields, crossed by the Glen Burn (Annex D). Also, crossing the south-eastern part of the Project site is a lade serving the Poteath farmstead, which lay approximately 500 m to the south of the Project site. This does not appear on subsequent maps and may have fallen into disrepair or been culverted. Fencebay Cottage is depicted as lying just outside the Project site's eastern boundary.
- 4.25 No changes are depicted on subsequent maps until 1980. This is the first map to depict the Hunterston Ore Terminal (WoSAS 13455). This was built between 1974 and 1979 to land ore and coal for British Steel Corporation's Scottish works and was linked directly to Ravenscraig by rail; an overhead conveyor and two gantry cranes carried coal to the railhead. Poteath and Poteath Cottage were demolished and a road leading to a quarry at Campbellton Farm was built for the transport of stone. The Project site takes in most of the stockyard, where three travelling cranes operated, as well as the jetty, where ships were loaded and unloaded. This is the largest such facility in the UK. Immediately to the north, is a lagoon built as a wildlife sanctuary and to the west the site of the direct reduction facility, the first of its kind in the UK.
- 4.26 No data is available regarding the construction methods employed. However, pre-development borehole data and a recent topographical survey are available. These indicate that where land was reclaimed, levels were raised from around 0.5 m AOD to 5-6 m AOD, but that outside these areas, levels in the stackyard were reduced from around 9 m to 5-6 m AOD.
- 4.27 Latterly the terminal served to land coal for electricity generation, but this came to an end when Longannet Power Station closed in 2016. The terminal was closed the same year. All major structures were subsequently demolished.

¹ <u>https://maps.nls.uk/view/422#zoom=6&lat=3372&lon=1885&layers=BT</u>

² Roy Highlands: <u>https://maps.nls.uk/geo/explore/#zoom=14&lat=55.74121&lon=-4.86940&layers=3&b=1</u> and Roy Lowlands: <u>https://maps.nls.uk/geo/explore/#zoom=14&lat=55.74121&lon=-4.86940&layers=4&b=1</u>

Environmental Impact Assessment Report | Appendix 6.1 DBA | February 2022 **rpsgroup.com**



4.28 Available evidence suggests that the Project site lay in intertidal and agricultural land through these periods, with some potential for a Post-Medieval farm. It is concluded that the Project site had low archaeological potential in relation to the Early Medieval, Medieval and Post-Medieval periods and negligible potential in relation to the Modern period prior to the development of the stockyard. The archaeological potential has been removed as a result of previous construction operations, which will likely to have removed any features that were present.

Palaeoenvironmental

4.29 Extensive geotechnical works were undertaken ahead of the construction of the Ore Terminal. Most of these recorded marine deposits of no palaeoenvironmental interest. However, two recorded peat deposits overlying the raised marine deposits in the southern part of the Project site, with a third recording silty clay with organic matter. As noted above, knowledge of sea level change in the Firth of Clyde is based on relatively few index points. If the peat had survived, it would have had potential to provide an additional index point that would aid the development of models of sea level change at a regional level. Unfortunately, the peat lay above the current ground level and has clearly been entirely removed.

Assessment of Significance (Non-Designated Assets)

- 4.30 There is one non-designated asset identified within the Project site: Hunterston Ore Terminal (WoSAS 13455). The construction of the Terminal was a significant development in Scotland's industrial history, marking a substantial investment in the country's steel industry. The incorporation of environmental mitigation measures into its design, such as the lagoon and surrounding bunds, illustrates a growing movement in the 1970s to reduce the impacts of industrial development. The role of its workforce in supporting the 1984 Miners Strike ties it to a significant period for industrial relations tied to the decline of the nation's heavy industry. However, the removal of most of its plant means there is little on the ground to illustrate its function and there is nothing to commemorate the Miners' Strike. It is considered that the remaining elements of the terminal are of local importance.
- 4.31 As identified by desk-based work, the archaeological and palaeoenvironmental potential of the Project site has been removed by previous development.



5 SITE CONDITIONS, THE PROJECT & REVIEW OF POTENTIAL DEVELOPMENT IMPACTS ON ARCHAEOLOGICAL ASSETS

Project Site Conditions

5.1 The Project site and surrounding area were visited on 7th December 2021. The Project site is currently vacant (Plates 1-10).

Project

- 5.2 Although current details are indicative, the Hunterston Cable Manufacturing Facility will comprise the construction and/or operation of:
 - preparation of a suitable development platform;
 - erection of steel portal framed buildings, with a total approx. 281,500 m² gross external area (GEA) with the tallest being 45 m AGL to eaves:
 - cable manufacturing equipment;
 - research and development laboratory;
 - control rooms, welfare facilities and heating/cooling plant, located within the main buildings;
 - cable extrusion tower up to 30 m x 65 m x 185 m AGL;
 - external plant comprising of switchgear and transformers, 12 no. 50 m diameter carousels and 12 no. cable carrying conveyors, stacked and feeding to 2 pairs of roller-pathways from the 50m diameter carousels to the jetty head;
 - 2 pairs of tensioner towers at the jetty head connected to the roller pathways by chutes;
 - access from the internal port road, internal access and circulation roads; and
 - drainage infrastructure, landscape and ecological planting.

Review of Potential Development Impacts on Designated Heritage Assets

5.3 Designated heritage assets are reviewed below in order to identify those where significant effects are likely to occur and which should therefore be carried through to assessment. This represents Stage 1 of the three-stage assessment process laid out in *Managing Change in the Historic Environment: Setting.* Subsequent stages are present in the EIAR Cultural Heritage chapter.

- 5.4 **Southannan Mansionhouse, Fairlie (SM333)** is approximately 500 m to the north-east of the main body of the Project site. It comprises the partially upstanding remains of a Post-Medieval tower and the buried and the buried remains of a chapel. It is surrounded by trees and hence divorced from the surrounding landscape. Its surroundings do not contribute to its cultural significance and it is considered that there is no potential for it to be affected by the Project.
- 5.5 **Castle Hill, earthwork SSE of Glenside (SM3305)** is approximately 560 m to the south-east of the Project site. It thought to be a prehistoric fortified settlement and is located on the northern side of the Glen Burn ravine. It is surrounded by trees and hence divorced from the surrounding landscape. Its surroundings do not contribute to its cultural significance and it is considered that there is no potential for it to be affected by the Project.



- 5.6 **Haylie House, chambered cairn (SM2482)** is located approximately 5 km to the north of the main body of the Project site. It comprises the remains of a chambered cairn; the cairn material was removed in the late 18th century, leaving only the chamber. It is surrounded by trees and hence divorced from the surrounding landscape. Its surroundings do not contribute to its cultural significance and it is considered that there is no potential for it to be affected by the Project.
- 5.7 **Little Cumbrae Castle (SM2195)** is located approximately 4.9 km to the south-west of the Project site. It is a tower house probably of early 15th century date. It has stood in ruins since being burnt by Cromwell in 1653. It stands on Castle Island off the east coast of Little Cumbrae and commands views over Fairlie Roads to the mainland. The Project will be visible from it and in combination with it from Little Cumbrae potentially resulting in an adverse impact upon its setting. It has therefore been taken through to assessment.
- 5.8 **Bushglen Mount, ENE of Bushglen (SM3336)** lies approximately 3.1 km to the south-east of the Project site. It comprises a 'much disturbed' mound that has been interpreted most recently as a barrow or a cairn. It lies outwith the ZTV and there are no locations from which it may be seen in combination with the Project. It is considered that there is no potential for it to be affected by the Project.
- 5.9 **Castle Knowe motte (SM3694)** is a mound located approximately 2 km to the south of the Project site. Although scheduled as a motte in 1975, this seems to relate entirely to 19th century speculation and the Ordnance Survey consistently recorded it as a natural feature with no evidence of archaeology throughout the 20th century³. The interpretation of the mound is therefore far from certain and it is considered that its cultural significance relates entirely to its possible archaeological interest. There is no potential for the Project to adversely affect it.
- 5.10 **Castle Hill fort (SM10390)** is approximately 5.4 km to the north of the Project site. It lies outwith the ZTV and there is no potential for it to be seen in combination with the Project in views that might contribute to its cultural significance. It is considered that there is no potential for it to be affected by the Project.
- 5.11 **Auld Hill fort, Portencross (SM2175)** lies approximately 4.3 km to the south-west of the Project site. Located on the top of Auld Hill, this multi-phase defensive site comprises an Iron Age fort and Medieval motte and bailey. It commands extensive views in all directions except the north and north-east; views in these directions are curtailed by Goldenberry Hill. It is likely that the site was chosen because of its naturally defensible topography and its commanding views over the Firth of Clyde. The ZTV indicates that only the Project's tower will be visible from the monument, at a distance of approximately 4.2 km. It will be seen projecting above Goldenberry Hill. This will not affect the views that re relevant to the monument's cultural significance and is therefore considered to represent a neutral change with no potential to affect its cultural significance.
- 5.12 **Fairlie Castle (SM317 & LB7315)** lies approximately 1.5 km to the north-east of the Project site. It comprises a simple rectangular-plan rubble-built tower of 15th century date. It has been roofless for a considerable period of time, but consent has been granted for its restoration as a dwelling and some work to this end has been undertaken. It lies at the fringe of the ZTV. There is some potential for it to be seen in combination with the castle. It is considered that there is some potential for it to be affected by the Project. It has therefore been taken through to assessment.
- 5.13 **Portencross Castle (SM327)** lies approximately 4.6 km to the south-west of the Project site. It is a 14th century tower house with later additions. It lies outwith the ZTV and there is no potential for it to be seen in combination with the Project in views that might contribute to its cultural significance. It is considered that there is no potential for it to be affected by the Project.

³ https://canmore.org.uk/site/41231/castle-knowe

Environmental Impact Assessment Report | Appendix 6.1 DBA | February 2022 **rpsgroup.com**



- 5.14 **Law Castle (LB14279) is** located approximately 4.5 km to the south-east of the Project site. It is a restored tower house of 15th century date. Whilst it lies within the ZTV it is surrounded by trees and not visible from the surrounding area. It is concluded that there is no potential for it to be affected by the Project.
- 5.15 **Sundial, Kirktonhall (LB14309)** is located 4.3 km to the south of the Project site in West Kilbride. It is an 18th century sundial. It lies outwith the ZTV and is not visible from the surrounding area. It is concluded that there is no potential for it to be affected by the Project.
- 5.16 **Hunterston Castle (LB14313)** is located approximately 1.4 km to the south-west of the Project site. It comprises a 15th or early 16th century keep with a 17th century house attached to the south. Its cultural significance in part derives from its setting in the surrounding designed landscape. There is potential for this contribution to be affected by the Project. It has therefore been taken through to assessment.
- 5.17 **Bath Street, Clark Memorial Church and gatepiers (LB37152)** is located in Largs 4.4 km to the north of the Project site. It is a 19th century church. It lies outwith the ZTV and there is no potential for it to be seen in combination with the Project. It is concluded that there is no potential for it to be affected by the Project.
- 5.18 **Greenock Road Brooksby Convalescent Home and gate piers (LB37165)** is located in Largs 4.8 km to the north of the Project site. It is a Classical house of 19th century date. It lies outwith the ZTV and there is no potential for it to be seen in combination with the Project. It is concluded that there is no potential for it to be affected by the Project.
- 5.19 **Skelmorlie Aisle and cemetery wall and gate piers (LB37198) and Brisbane Aisle (LB37199)** are located in Largs 4.4 km to the north of the Project site. They are the surviving elements of the 17th century Old Church, the rest of which was demolished in 1802. They lie outwith the ZTV and there is no potential for them to be seen in combination with the Project. It is concluded that there is no potential for them to be affected by the Project.
- 5.20 **Episcopal Cathedral with collegiate buildings and cloister (LB37824)** is located on the northern fringe of Millport, approximately 2.7 km to the north-west of the Project site. This dates to the 19th century. It lies outwith the ZTV and there is no potential for it to be seen in combination with the Project. It is concluded that there is no potential for it to be affected by the Project.
- 5.21 Kelburn Castle, including walled courtyard with gate piers to north and adjoining garden walls to northwest, Kelburn Castle Estate, Fairlie (LB7294), Monument to John, 3rd Earl of Glasgow, Kelburn Castle Estate, Fairlie (LB7295) and Sundial to west of Kelburn Castle, Kelburn Castle Estate, Fairlie (LB7298) lie approximately 3.1 km to the north-north-east of the Project site. Whilst the ZTV indicates that the Project will be visible from the walled garden (LB7294), it will in practice be screened by trees and walls. It is concluded that there is no potential for them to be affected by the Project.
- 5.22 The Category B and C Listed Buildings predominantly lie outwith the ZTV and are not visible in the wider landscape. Consequently, there is no potential for the Project to affect their setting and they are not considered further. Where this is not the case, the Project will be seen in general views, with no potential for a significant effect to occur. The exception to this is **Hunterston House** (LB14286), which has a designed relationship with the wider landscape. There is potential for its significance to be adversely affected and it has therefore been taken through to assessment.
- 5.23 **Kelburn Castle IGDL** lies approximately 2 km to the north-north-east within the Project site. Elements lie within the ZTV. As the design of the landscape incorporates views to the surrounding landscape there is potential for the Project to affect its cultural significance. It has therefore been taken through to assessment.
- 5.24 **Millport Conservation Area** lies approximately 2 km to the west of the Project site. It lies partially within the ZTV and there is potential for views from it that contribute to its significance to be affected. It has therefore been taken through to assessment.



Review of Potential Development Impacts on Non-Designated Assets

- 5.25 One heritage asset is recorded within the Project site: Hunterston Ore Terminal. The project site has been cleared of plant associated with the Terminal and it is therefore considered that the Project has no potential to adversely affect it.
- 5.26 The construction phase of the Project would result in ground disturbance across most of the Project site. Previous ground disturbance will have removed any archaeology that may have been present. It is concluded that there is no potential for non-designated assets to be affected.



6 SUMMARY AND CONCLUSIONS

- 6.1 This baseline assessment draws together the available archaeological, historic, topographic and land-use information in order to clarify the heritage significance and archaeological potential of a 50 ha site proposed for a cable manufacturing facility near Largs, North Ayrshire, and to identify heritage assets in the surrounding area that may be affected by the Project.
- 6.2 There are no designated heritage assets in the Project site.
- 6.3 The ZTV indicates that the Project may adversely affect the setting of seven designated heritage assets: the Category A-listed Hunterston Castle, the scheduled Little Cumbrae Castle, Little Cumbrae Old Lighthouse and Fairlie Castle, the Category B-Listed Hunterston House, Kelburn Castle IGDL and Millport Conservation Area. It is considered that there is no potential for significant effects in respect of other designated heritage assets. These seven assets have been taken through to assessment. This is presented in the EIAR Cultural Heritage chapter.
- 6.4 There is one non-designated heritage asset within the Project site, the site of the former Hunterston Ore Terminal. The removal of most of its plant following closure of the terminal in 2016 means there is little on the ground to illustrate its function, and the remaining elements of the terminal are assessed to be of no more than local importance. The Project will have no additional effect on this asset.
- 6.5 The Project site was subject to substantial ground disturbance that will have removed any archaeological features that may have been present. It is concluded that there is no potential for unrecorded archaeology to be affected.



REFERENCES

Internet

British Geological Survey – <u>http://www.bgs.ac.uk/discoveringGeology/geologyOfBritain/viewer.html</u>

Historic Environment Scotland

WoSAS HER extract

Bibliographic

Chartered Institute for Archaeologists *Standard & Guidance for historic environment desk-based assessment* 2014, updated 2020.

EnviroCentre (2009) Hunterston Intrusive Investigation.

Headland Archaeology (2010) 'Chapter 17: Cultural Heritage and Archaeology' in *Hunterston CCS Environmental Statement.*

Historic Environment Scotland 2014 *Our Place in Time - the Historic Environment Strategy for Scotland.*

Historic Environment Scotland 2019 Historic Environment Policy for Scotland

Historic Environment Scotland 2020 Managing Change in the Historic Environment: Setting

SNH & HES 2018 Environmental Impact Assessment Handbook

Scottish Government 2014 Scottish Planning Policy

Shennan, I. and Bradley, S.L. and Edwards, R. (2018) 'Relative sea level changes and crustal movements in Britain and Ireland since the Last Glacial Maximum.', *Quaternary science reviews.*, 188. pp. 143-159.

Tipping, R & Tisdall, E (2005) 'The landscape context of the Antonine Wall: a review of the literature' *Proc Soc Antiq Scot*, 135 (2005), 443–469

Wessex Archaeology (2014) Coalie: Data Structure Report 2014.

Cartographic

Gordon, R 1654 Cunninghamia

Roy, W Military Survey 1747-55

Thomson, J 1832 Northern Part of Ayrshire

Ordnance Survey 1864, 1898, 1912, 1957-8, 1967-9, 1976, 1980, 2001, 2006, 2020








Figure 1 Site Location





Figure 2 Designated Heritage Assets

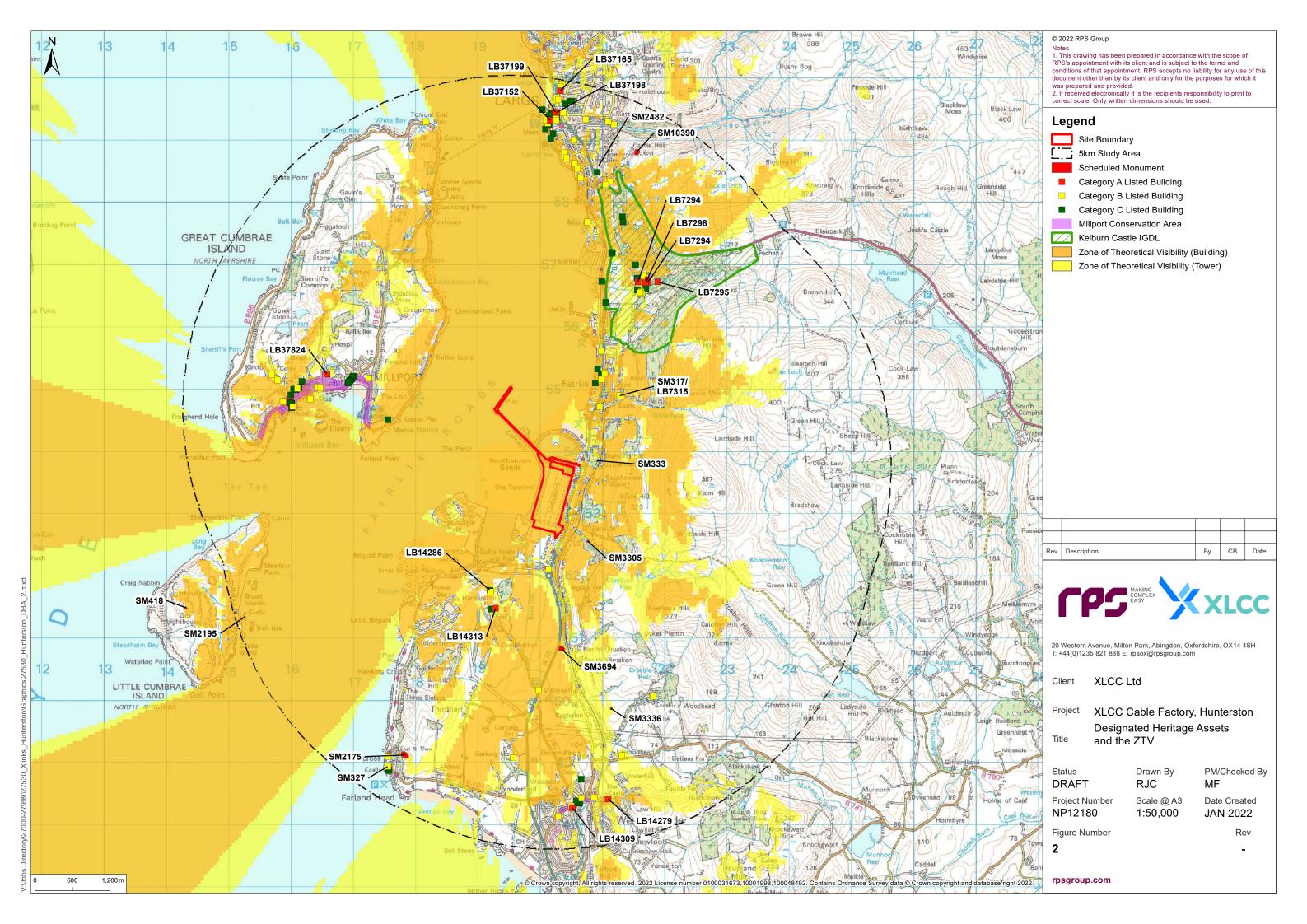




Figure 3 HER Entries

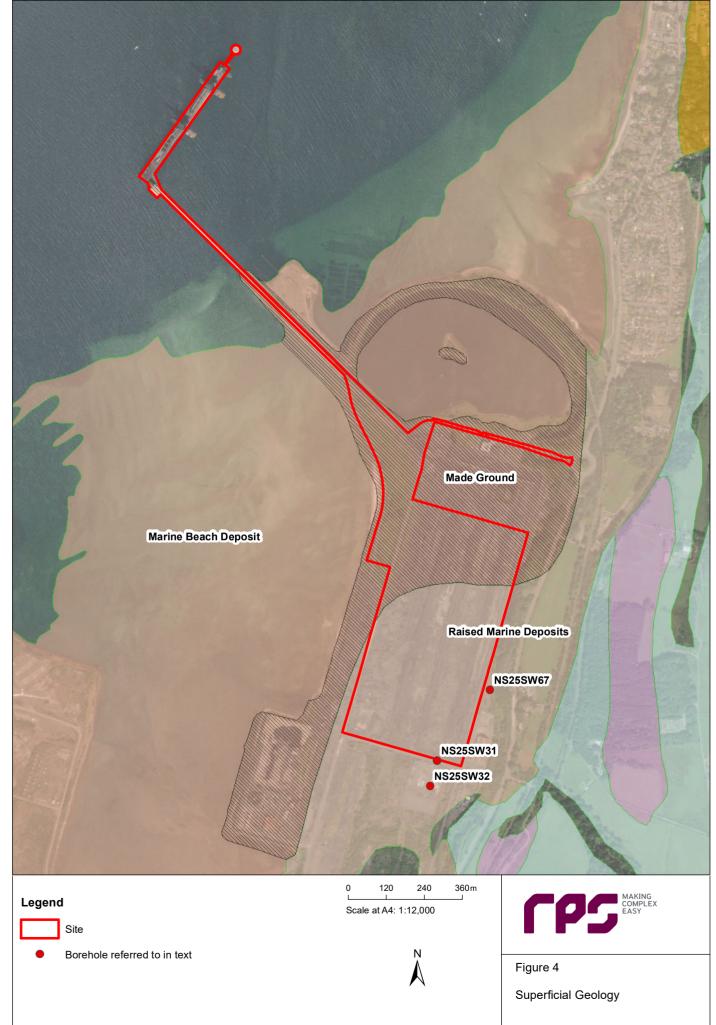
NAME 20/01/2022





Figure 4 Superficial Geology

NAME 20/01/2022



© Crown Copyright and database right 2022. All rights reserved. Licence number 100022432 Source: Esri, Maxar, GeoEye, Earthstar Geographics, CNES/Airbus DS, USDA, USGS, AeroGRID,










Plate 1 Representative view north across the Project site



Plate 2 View from Hunterston Castle towards Hunterston House





Plate 3 Hunterston Castle viewed from the south-east (north of VP3), Hunterston House is seen in the background



Plate 4 View towards the Project site from the same location





Plate 5 View from VP3 towards Hunterston Castle



Plate 6 Hunterston House seen from the north





Plate 7 View towards Project site from Power Station Road at northern limit of Hunterston House parkland.



Plate 8 View Fairlie Castle (SM317) showing screening.






Plate 9 View looking south towards Fairlie Castle (SM317) from Castle Walk, Project site to right of shot.



Plate 10 View from Castle Hill earthwork (SM3305) towards the Project site









Scheduled Monuments

XLCC CABLE FACTORY - HUNTERSTON



Reference	Title
SM3305	Castle Hill, earthwork SSE of Glenside
SM2482	Haylie House, chambered cairn
SM2195	Little Cumbrae Castle
SM3336	Bushglen Mount, NE of Bushglen
SM3694	Castle Knowe, motte
SM10390	Castle Hill, fort
SM333	Southannan Mansionhouse, Fairlie
SM2175	Auld Hill, fort, Portencross
SM317	Fairlie Castle
SM327	Portencross Castle
SM418	Old Lighthouse, Little Cumbrae



Annex B

Listed Buildings



Reference	Title	Category
LB14279	LAW CASTLE	А
LB14309	SUNDIAL, KIRKTONHALL	А
LB14313	HUNTERSTON CASTLE	А
LB37152	BATH STREET, CLARK MEMORIAL CHURCH AND GATEPIERS	А
LB37165	GREENOCK ROAD BROOKSBY CONVALESCENT HOME AND GATEPIERS	А
LB37198	SKELMORLIE AISLE AND CEMETERY WALL AND GATE PIERS	А
LB37199	SKELMORLIE AISLE, BRISBANE AISLE	А
LB37824	EPISCOPAL CATHEDRAL WITH COLLEGIATE BUILDINGS AND CLOISTER	А
LB7294	Kelburn Castle, including walled courtyard with gatepiers to north and adjoining garden walls to northwest, Kelburn Castle Estate, Fairlie	А
LB7294	Kelburn Castle, including walled courtyard with gatepiers to north and adjoining garden walls to northwest, Kelburn Castle Estate, Fairlie	А
LB7294	Kelburn Castle, including walled courtyard with gatepiers to north and adjoining garden walls to northwest, Kelburn Castle Estate, Fairlie	А
LB7294	Monument to John, 3rd Earl of Glasgow, Kelburn Castle Estate, Fairlie	A
LB7295 LB7298	Sundial to west of Kelburn Castle, Kelburn Castle Estate, Fairlie	A
LB7298	MONUMENT, TOMONT END	B
LB830	FAIRLIE VILLAGE FAIRLIE SCHOOL AND GATEPIERS	B
LB7292	FAIRLIE VILLAGE FAIRLIE VILLAGE HALL	B
LB7293 LB7314	FAIRLIE VILLAGE PAIRLIE VILLAGE HALL FAIRLIE VILLAGE 8 BURNFOOT ROAD BURNSIDE	B
LB7314 LB7315	FAIRLIE VILLAGE FAIRLIE CASTLE	В
		В
LB7317 LB13899	FAIRLIE VILLAGE FAIRLIE PARISH CHURCH HARBOURS, PORTENCROSS	В
LB13899 LB13899	· · · · · ·	В
LB13899 LB14282	HARBOURS, PORTENCROSS CROSBIE TOWERS	В
LB14282 LB14283	LAWOODHEAD	В
LB14283 LB14286	HUNTERSTON HOUSE	
		B
LB14307	ST ANDREWS (FORMERLY ST BRIDE'S) CHURCH OF SCOTLAND.	
LB14308	KIRKTONHALL (OFFICES OF AYR COUNTY COUNCIL)	B
LB14312	WEST KILBRIDE STATION	B
LB14314	HUNTERSTON GATE (NORTH PILLARS)	B
LB14315	HUNTERSTON GATE (SOUTH PILLARS)	В
LB19686		B
LB37147	1 ANTHONY ROAD, WARRISTON	B
LB37153	BATH STREET, ST JOHN'S CHURCH	B
LB37155	30 BATH STREET, LIBRARY (FORMER BATH HOUSE)	В
LB37159	5 BROOMFIELD CRESCENT LITTLERAITH	В
LB37160	BROOMFIELD PLACE/JOHN ST ELDERSLIE HOTEL (BUILDING TO SOUTH) AND GATEPIERS	В
LB37161	BROOMFIELD PLACE ELDERSLIE HOTEL (BUILDING TO NORTH; FORMERLY PRIORY LODGE)	В
LB37162	CHARLES STREET, WHITELODGE HOTEL (FORMERLY BLACKDALES)	В
LB37163	GALLOWGATE STREET ST COLUMBA'S PARISH CHURCH	В
LB37164	11 GATESIDE STREET	В
LB37166	GREENOCK ROAD, MOORBURN HOUSE	В
LB37166	GREENOCK ROAD, MOORBURN HOUSE	В



Reference	Title	Category
	GREENOCK ROAD/ 1-9 (ODD NOS) NELSON STREET, NARDINI LOUNGE, CAFE	
LB37170	AND RESTAURANT	В
LB37172	HALKSHILL	В
LB37173	HALKSHILL HOUSE, SUMMER HOUSE (TO WEST)	В
LB37175	4 JOHN STREET, CURLING HALL LODGE	В
LB37176	KILBIRNIE ROAD, CEMETERY LODGE AND WALLS	В
LB37176	KILBIRNIE ROAD, CEMETERY LODGE AND WALLS	В
LB37177	LARGS BATTLE MONUMENT ("THE PENCIL")	В
LB37183	33-45 MAIN STREET ROYAL BANK BUILDING (ODD NOS)	В
LB37186	72, 74 MAIN STREET	В
LB37189	2 MAY STREET SHERWOOD HOTEL	B
LB37194	2 NELSON STREET	B
LB37197	WATERSIDE STREET "THREE SISTERS" MERIDIAN PILLARS	B
LB37825	THE GARRISON, INCLUDING WALLED GARDEN AND ENTRANCE GATEWAYS	В
LB37825	THE GARRISON, INCLUDING WALLED GARDEN AND ENTRANCE GATEWAYS	B
LB37826	OLD HARBOUR	В
LB37827	OLD GRAVEYARD, KIRKTON	В
LB37828	MID-KIRKTON	В
LB37829	KIRKTON HOUSE	В
LB37830	MILLBURN HOUSE	В
LB37834	NO. 9 QUAYHEAD	В
LB37836	SPRINGFIELD, BUTE TERRACE	В
LB37843	9, 10 MARINE PARADE, EASTWOOD	В
	RITCHIE STREET, OVERTON CHURCH (CHURCH OF SCOTLAND), INCLUDING	
LB51402	BOUNDARY WALL, GATEPIERS AND GATES	В
	Kelburn Country Centre (former stables and home farm) including cottages to	
	south block and excluding additions to north block and buildings to east of	
LB7296	courtyard, Kelburn Castle Estate, Fairlie	В
	Kelburn Country Centre (former stables and home farm) including cottages to	
	south block and excluding additions to north block and buildings to east of	
LB7296	courtyard, Kelburn Castle Estate, Fairlie	В
	Kelburn Country Centre (former stables and home farm) including cottages to	
	south block and excluding additions to north block and buildings to east of	_
LB7296	courtyard, Kelburn Castle Estate, Fairlie	В
	Kelburn Country Centre (former stables and home farm) including cottages to	
107206	south block and excluding additions to north block and buildings to east of	Б
LB7296	courtyard, Kelburn Castle Estate, Fairlie	В
	Kelburn Country Centre (former stables and home farm) including cottages to south block and excluding additions to north block and buildings to east of	
LB7296	courtyard, Kelburn Castle Estate, Fairlie	В
LD7290	Kelburn Country Centre (former stables and home farm) including cottages to	Б
	south block and excluding additions to north block and buildings to east of	
LB7296	courtyard, Kelburn Castle Estate, Fairlie	В
	Kelburn Country Centre (former stables and home farm) including cottages to	
	south block and excluding additions to north block and buildings to east of	
LB7296	courtyard, Kelburn Castle Estate, Fairlie	В
	Sundial and circular basin to northwest of Kelburn Castle, Kelburn Castle Estate,	
LB7299	Fairlie	В



Reference	Title	Category
LB7291	FAIRLIE VILLAGE FAIRLIE PARISH CHURCH HALL (FORMER FREE CHURCH)	С
LB7305	KELBURN FOOT FORMER LODGE	С
LB7316	FAIRLIE VILLAGE THE CAUSEWAY ROCKHAVEN	С
LB14281	WEST COTTAGE AND CASTLE COTTAGE, PORTENCROSS	С
LB14281	WEST COTTAGE AND CASTLE COTTAGE, PORTENCROSS	С
LB14287	WELL IN FRONT OF MANSION	С
LB14288	WALLED GARDEN, HUNTERSTON	С
LB14306	WEST KILBRIDE BARONY PARISH CHURCH AND GRAVEYARD	С
LB14306	WEST KILBRIDE BARONY PARISH CHURCH AND GRAVEYARD	С
LB14310	MONUMENT IN CEMETERY TO DR. ROBERT SIMPSON	С
LB37151	21 BATH STREET, THE COTTAGE (ENTERED THROUGH PEND)	С
LB37154	2-10 BATH STREET (EVEN NOS)	С
LB37156	BATH STREET/PROMENADE WAR MEMORIAL	С
LB37157	32, 34 BOYD STREET	С
LB37171	HAILIE HOUSE	С
LB37174	HARBOUR	С
LB37178	1 MAIN STREET/2 GALOWGATE STREET	С
LB37179	5-11 MAIN STREET (ODD NOS)	С
LB37180	21 MAIN STREET	С
LB37181	23 MAIN STREET	С
LB37182	25-29 MAIN STREET (ODD NOS)	С
LB37184	47 MAIN STREET MILL KNITWEAR	С
LB37185	20 MAIN STREET BANK OF SCOTLAND BUILDING	С
LB37187	1 MAKERSTON PLACE/1 BURNLEA ROAD	С
LB37188	MAKERSTON PLACE, PUBLIC FOUNTAIN	С
LB37191	67 NELSON STREET	С
LB37193	75 NELSON STREET	С
LB37196	UNION STREET DUNN MEMORIAL HALL	С
LB37823	BUTE TERRACE, FORMER UNITED PRESBYTERIAN MANSE	С
LB37832	NOS. 4, 6, 8 AND 10 CARDIFF STREET	С
LB37832	NOS. 4, 6, 8 AND 10 CARDIFF STREET	С
LB37832	NOS. 4, 6, 8 AND 10 CARDIFF STREET	С
LB37832	NOS. 4, 6, 8 AND 10 CARDIFF STREET	С
LB37833	NOS. 1-7 CLYDE STREET	С
LB37833	NOS. 1-7 CLYDE STREET	С
LB37835	FAIRLIE BANK, BUTE TERRACE	С
LB37837	SEAVIEW, BUTE TERRACE	С
LB37838	STRAHOUN BUTE TERRACE	С
LB37839	DEVENPORT PLACE 14-25 (ODD AND EVEN NUMBERS)	С
LB37839	DEVENPORT PLACE 14-25 (ODD AND EVEN NUMBERS)	С
LB37839	DEVENPORT PLACE 14-25 (ODD AND EVEN NUMBERS)	С
LB37839	DEVENPORT PLACE 14-25 (ODD AND EVEN NUMBERS)	С
LB37839	DEVENPORT PLACE 14-25 (ODD AND EVEN NUMBERS)	С
LB37839	DEVENPORT PLACE 14-25 (ODD AND EVEN NUMBERS)	С
LB37839	DEVENPORT PLACE 14-25 (ODD AND EVEN NUMBERS)	С



Reference	Title	Category
LB37839	DEVENPORT PLACE 14-25 (ODD AND EVEN NUMBERS)	С
LB37839	DEVENPORT PLACE 14-25 (ODD AND EVEN NUMBERS)	С
LB37840	KELBURN STREET, NOS. 10, 11, 12 AND 13	С
LB37840	KELBURN STREET, NOS. 10, 11, 12 AND 13	C
LB37841	KELBURN STREET, NOS. 8 AND 9	C
LB37842	KELBURN STREET, NOS. 6 AND 7	C
LB37842	KELBURN STREET, NOS. 6 AND 7	С
LB50774	73 MAIN STREET AND 1 HUNTERSTON ROAD	С
	MILLPORT, BUTE TERRACE, CUMBRAE PARISH CHURCH (CHURCH OF	
LB50968	SCOTLAND), INCLUDING BOUNDARY WALL AND GATEPIERS	С
LB51722	FAIRLIE, 59 MAIN ROAD, FAIRLIE LODGE, INCLUDING BOUNDARY WALL	С
	THE ROBERTSON BUILDING, MILLPORT FIELD CENTRE, MARINE PARADE,	
LB52288	MILLPORT, ISLE OF CUMBRAE	C
	Kelburn Bridge over Kel Burn on south approach drive, Kelburn Castle Estate,	
LB7300	Fairlie	C
	North Offices (former Stables and Coach House) to North West of Kelburn	
LB7297	Castle, Kelburn Castle Estate, Fairlie	C C
LB7302	South Drive Gatepiers and Gates, Kelburn Castle Estate, Fairlie	_
LB7302	South Drive Gatepiers and Gates, Kelburn Castle Estate, Fairlie	С
LB7304	North Lodge and Gatepiers, excluding flat roof additions to north and east, Kelburn Castle Estate, Fairlie	С
LD/304	North Lodge and Gatepiers, excluding flat roof additions to north and east,	C
LB7304	Kelburn Castle Estate, Fairlie	с
207301	North Lodge and Gatepiers, excluding flat roof additions to north and east,	
LB7304	Kelburn Castle Estate, Fairlie	с
LB52408	Gamekeeper CÖs Cottage, Kelburn Castle Estate, Fairlie	С
LB52407	Garden Cottage, Kelburn Castle Estate, Fairlie	C
LB52406	Kennels, Kelburn Castle Estate, Fairlie	C
	Museum Building excluding shelter addition to rear, Kelburn Castle Estate,	-
LB52409	Fairlie	С



Annex C

WoSAS HER Entries



WOSASPIN	Site Name	Туре
5236	Hunterston Sands	Flint
5793	Underbank / Southannan	Chapel; Castle
5798	Diamond Hill / Kaim Hill	Standing Stone (possible)
5799	Black Hill	Enclosure
5802	Fairlie High Station	Railway Station
5804	Diamond Hill	Cup-and-ring-markings
5805	Diamond Hill	Food Vessel; Cinerary Urn
5807	Castle Hill, Glenside	Homestead (possible)
13268	Southannan Mains	Cup-markings
13455	Hunterston, British Steel Terminal / Hunterston Ore Terminal / Outer	Ore Terminal
	Clyde Estuary	
42929	Hunterston, Biglees / Poteathbank Cottage	Building
43000	Hunterston House, Hunterston Gate / North Pillars	Gate; Gate Pier
43014	Fairlie, Southannan / A78	Country House
53439	Southannan / South lennen; Southannan Castle; Underbank;	Designed landscape
54596	Fairlie Sands	Boat House
62914	Hunterston Sands	Structure
62915	Hunterston Sands	Structure
67918	Fencefoot	Carved Stone; Lintel



Annex D

Historic Mapping

Historical Mapping Legends

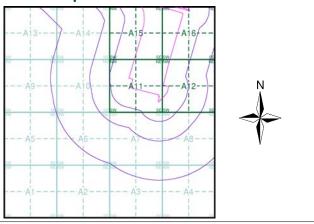
Ordnance	Survey County Seri	es 1:10,560	Ord	dnance Surve	y Plan 1	:10,000		1:10,000 Ras	ster Mapp	oing
Grav Pit	vel Sand Pit	۱۳۳۶٬۹۹۹ ۱۳۳۶ Other	Contraction of the second	Chalk Pit, Clay Pit or Quarry		, Gra∨el Pit		Gravel Pit		Refuse tip or slag heap
C Quar	rry Shingle	Orchard		Sand Pit	, 	Disused Pit		Rock		Rock (scattered)
^{**} ***** ******** ********************	ers	Marsh		Refuse or Slag Heap		Lake, Loch or Pond		Boulders	000 000	Boulders (scattered)
		947 1457 स.477 माइन 947 रेकी 147 147 रेकी 148		Dunes	°°°°°	Boulders	(Shingle	Mud	Mud
Mixed Wood	d Deciduous	Brushwood	* * *	Coniferous Trees	$\Diamond \circ \circ \diamond$	Non-Coniferous Trees	Sand	Sand		Sand Pit
		AND	ቀ ቀ ቀ	Drchard በი_	Scrub	אין Coppice	1111111	Slopes General detail	للللللللل	Top of cliff Underground
Fir	Furze	Rough Pasture	ന്ന് ല ന	Bracken MIIII	Heath '	、,,,, Rough Grassland		- Overhead detail		detail Narrow gauge railway
		rigonometrical Station	<u></u> N	/larsh 、、、\////	Reeds	<u>→</u> Saltings		Multi-track railway		Single track railway
•		ench Mark Vell, Spring,	B	Direct Building	ion of Flow of V	vater	_•_•	County boundary (England only) District, Unitary,	•••••	Ci∨il, parish or community boundary
• Si		Boundary Post		Hasshouse	AN A	Sand		Metropolitan, London Borough boundary		Constituency boundary
Sketched Contour	Instrumenta Contour	200	₩₩₩₩ s	loping Masonry	Pylon — — Pole	Electricity Transmission Line	¢* **	Area of wooded ∨egetation	۵۵ ۵۵	Non-coniferou trees
Main Roads	Fenced Minor Road	Fenced S			·	-	C) C)	Non-coniferous trees (scattered)	** **	
MORE SUMMARY MALE	Un-Fenced	Un-Fenced	Cutting		ent 	_ Standard Gauge Multiple Track Standard Gauge	↑ ↑	Coniferous trees (scattered)	$\underline{\hat{\nabla}}$	Positioned tree
The second second second	Road over	Railway o∨er	Road ''' '' Under			Single Track	4 4 4 4	Orchard	ж Ж	Coppice or Osiers
And the second s	Railway Railway over	River	-+++			or Mineral Line + Narrow Gauge	ளர், வர்,	Rough Grassland	aallin aallin	Heath
A CONTRACTOR OF A CONTRACTOR O	Road over	 Level Crossing Road over 		- Geographical Cou	-		00_ 00_	Scrub	ג <u>™ר</u> א <u>י</u> ער	Marsh, Salt Marsh or Reed
	River or Canal)	Stream		Administrative Co or County of City Municipal Boroug Burgh or District (h, Urban or Ru	_	S	Water feature	← ←	Flow arrows
	Road over Stream			Bereven Burnha	or County Cons		MHW(S)	Mean high ' water (springs)	MLW(S)	Mean low water (springs Electricity
	County Boundary (Geographic County & Ci∨il Parish Boundar	,		Shown alternately wh			+-	Telephone line (where shown) Bench mark	-• • -	transmission l (with poles)
 . _ .		Parish Boundary	Ch Cł	oundary Post or Stone nurch	PO F	Police Station Post Office	← BM 123.45 m	(where shown)	Δ	Triangulation station
<u>-</u>	Administrati∨e County & Civil I	I	CH CI	ub House		Public Convenience Public House		Point feature (e.g. Guide Post	\boxtimes	Pylon, flare st
	County Borough Boundary (Er			re Engine Station				· •		or lighting tow
+·+·+·+	-		FB Fo Fn Fo GP Gu	re Engine Station oot Bridge ountain uide Post le Post	SB S Spr S TCB 1	ignal Box pring elephone Call Box elephone Call Post	•	or Mile Stone) Site of (antiquity)		or lighting tow Glasshouse

rps

Historical Mapping & Photography included:

Mapping Type	Scale	Date	Pg
Ayrshire	1:10,560	1857	2
Argyllshire	1:10,560	1869	3
Argyllshire	1:10,560	1897	4
Ayrshire	1:10,560	1897	5
Ayrshire	1:10,560	1911 - 1912	6
Argyllshire	1:10,560	1938	7
Ordnance Survey Plan	1:10,000	1957 - 1958	8
Ordnance Survey Plan	1:10,000	1970	9
Ordnance Survey Plan	1:10,000	1980 - 1987	10
10K Raster Mapping	1:10,000	2001	11
Street View	Variable		12

Historical Map - Slice A



Order Details

Order Number: Customer Ref: National Grid Reference: 219970, 652810 Slice: Site Area (Ha): Search Buffer (m):

287571652_1_1 JER9266 А 54.89 1000

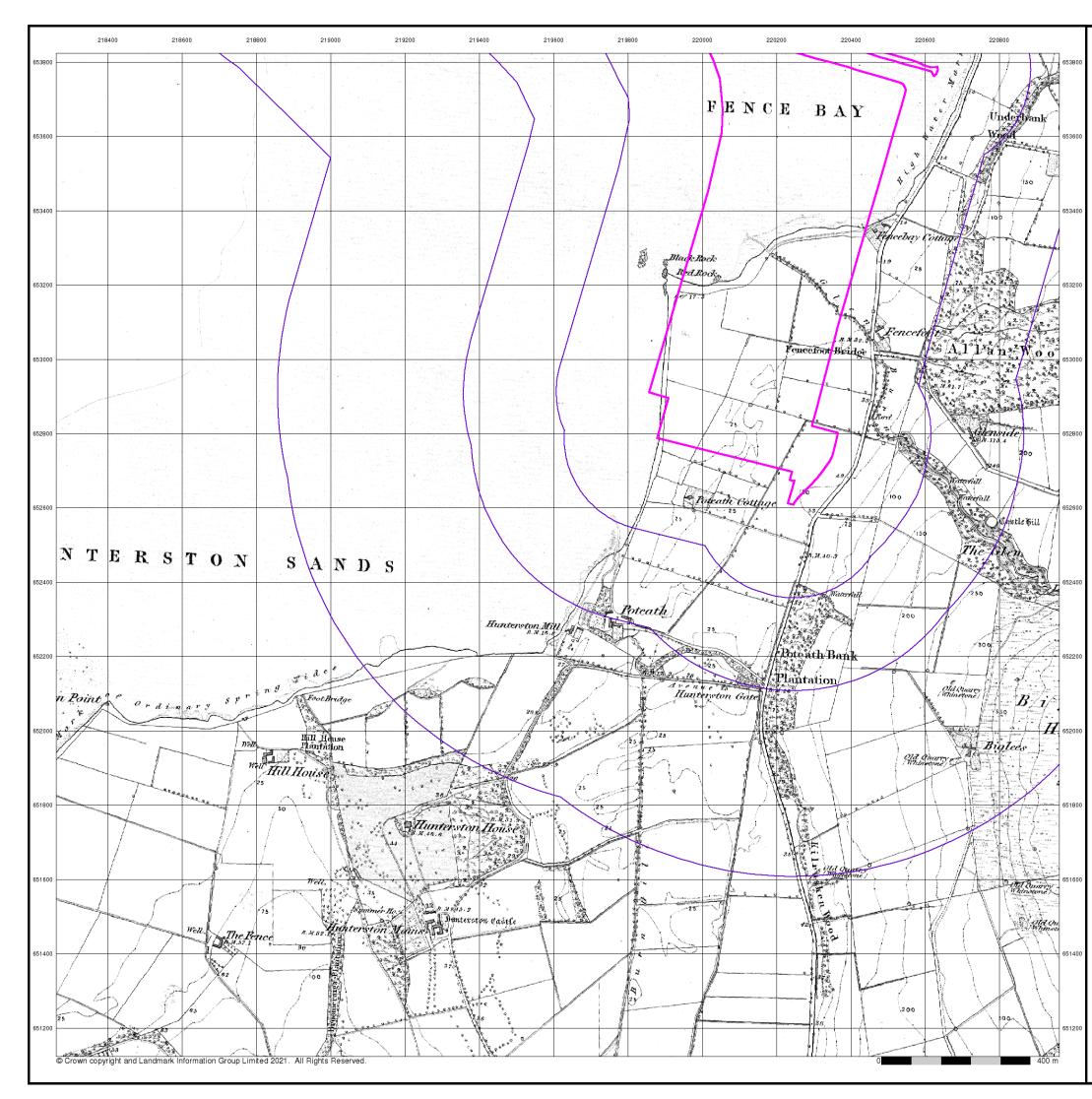
Site Details Site at 219948,653824



0844 844 9952 0844 844 9951 www.envirocheck.co.uk

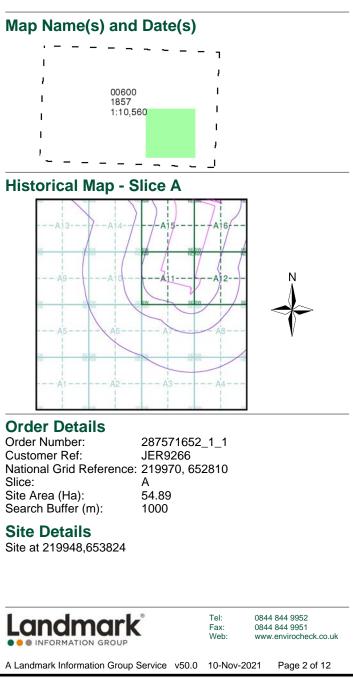
Tel: Fax: Web:


A Landmark Information Group Service v50.0 10-Nov-2021 Page 1 of 12






Ayrshire Published 1857 Source map scale - 1:10,560

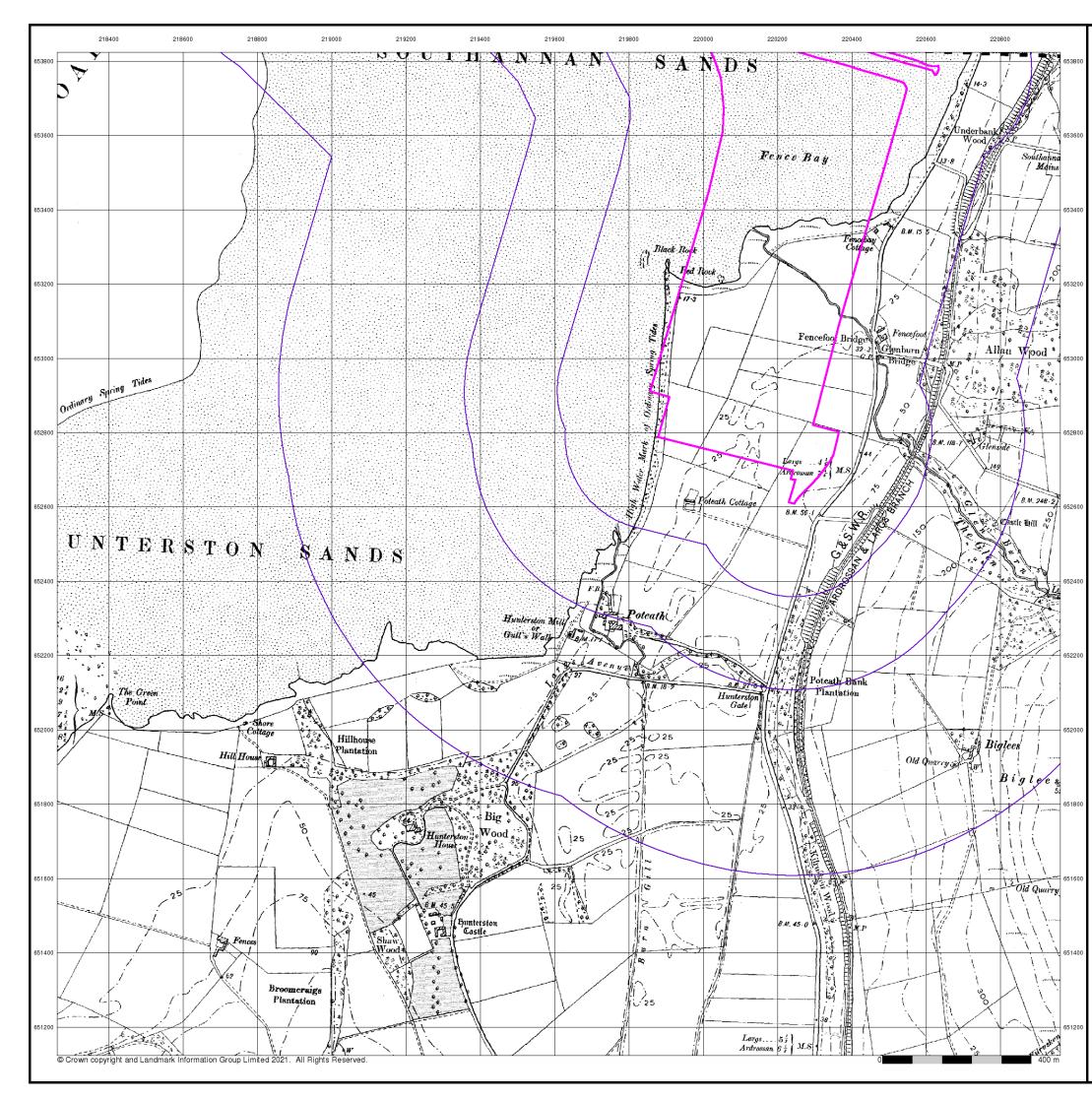






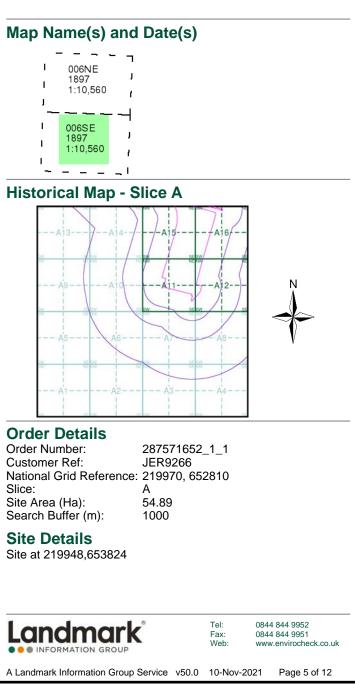


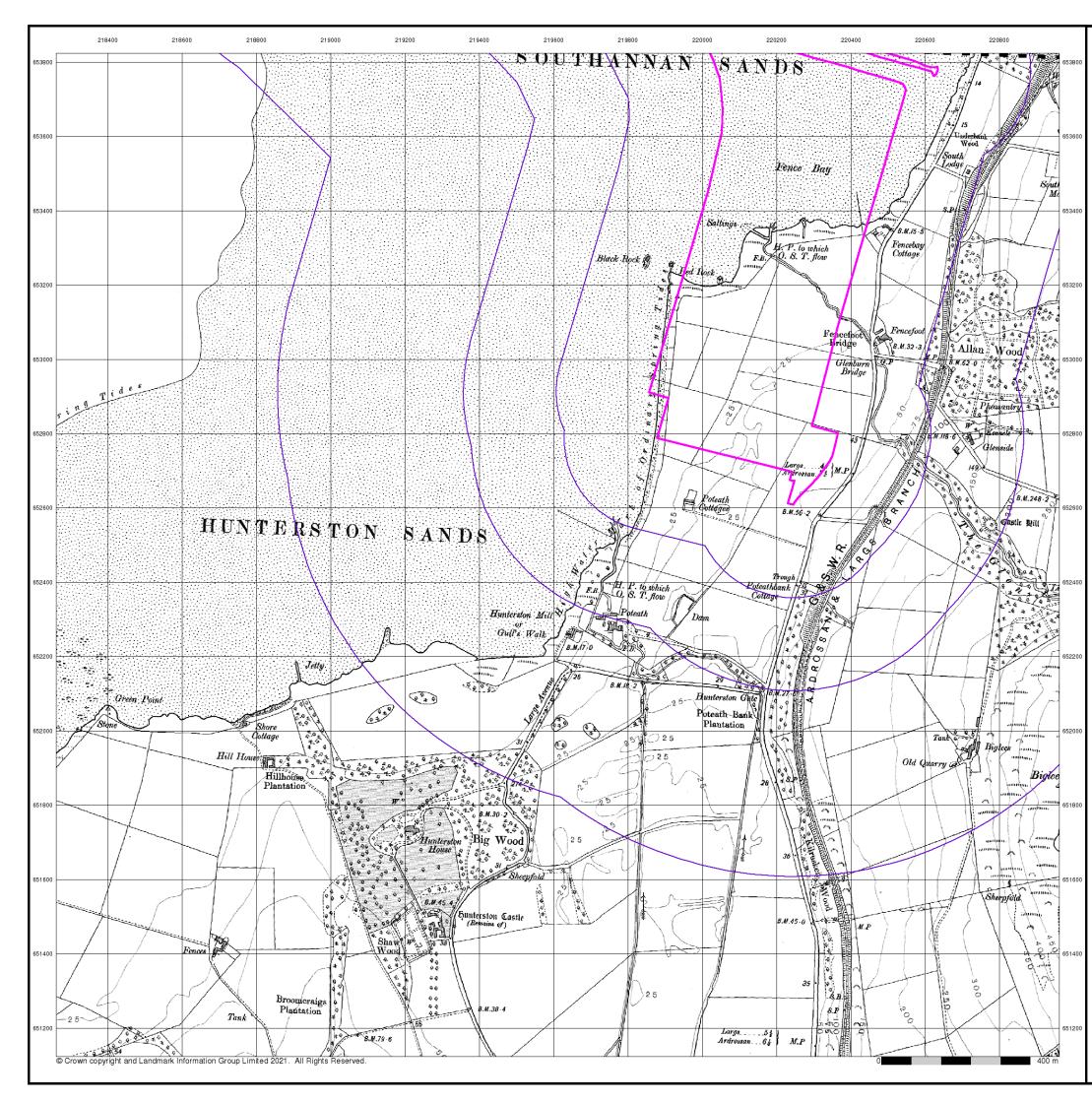






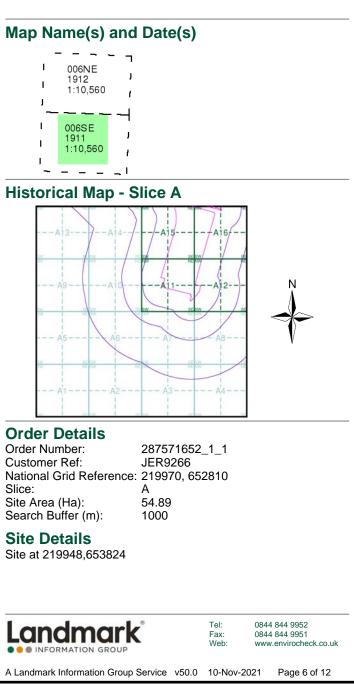
Ayrshire Published 1897 Source map scale - 1:10,560






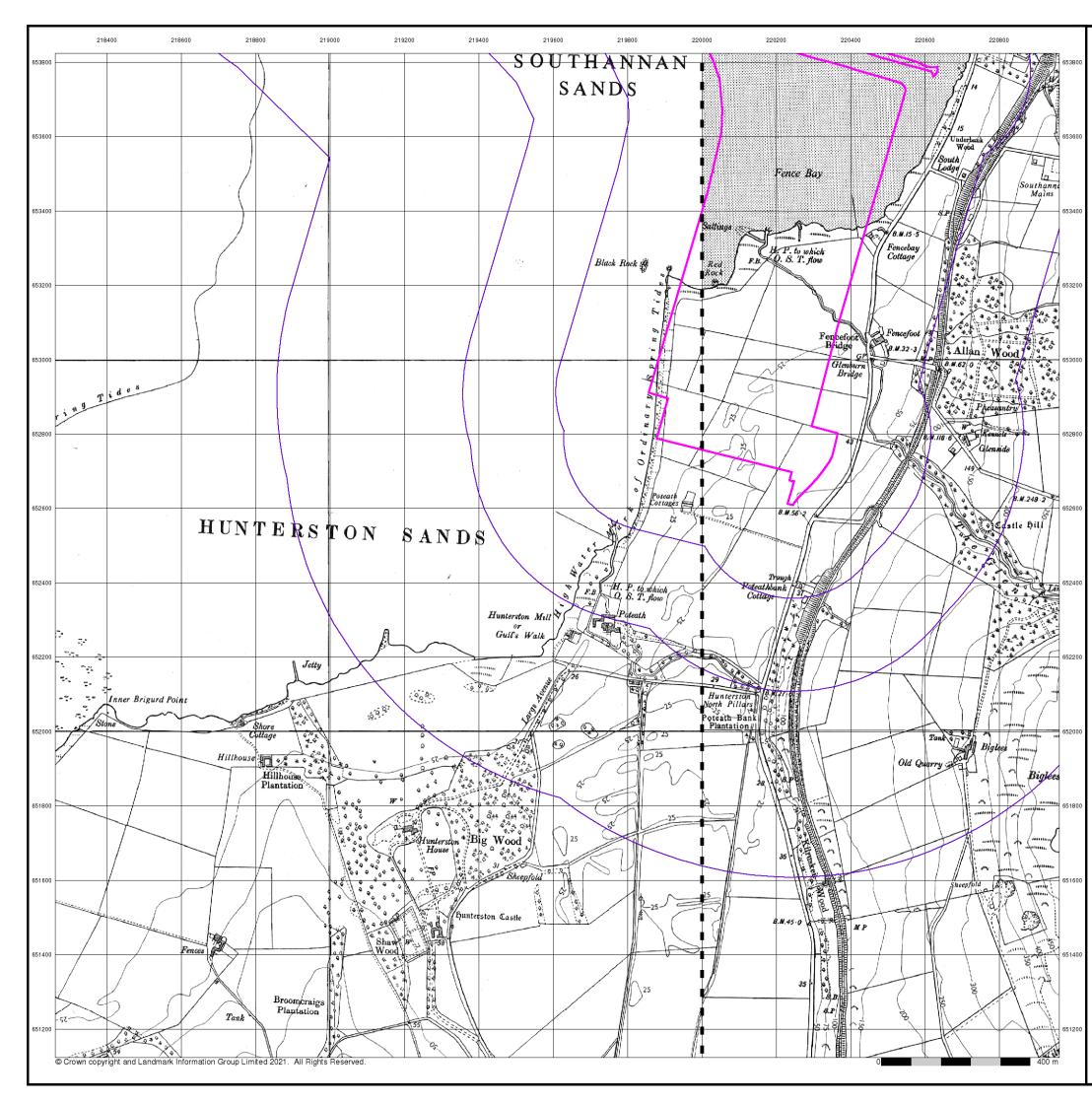


Ayrshire Published 1911 - 1912 Source map scale - 1:10,560



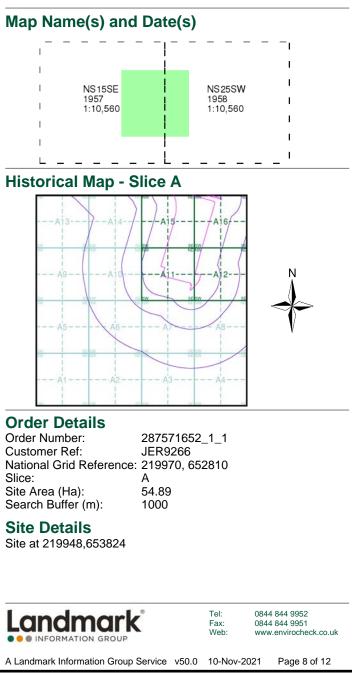


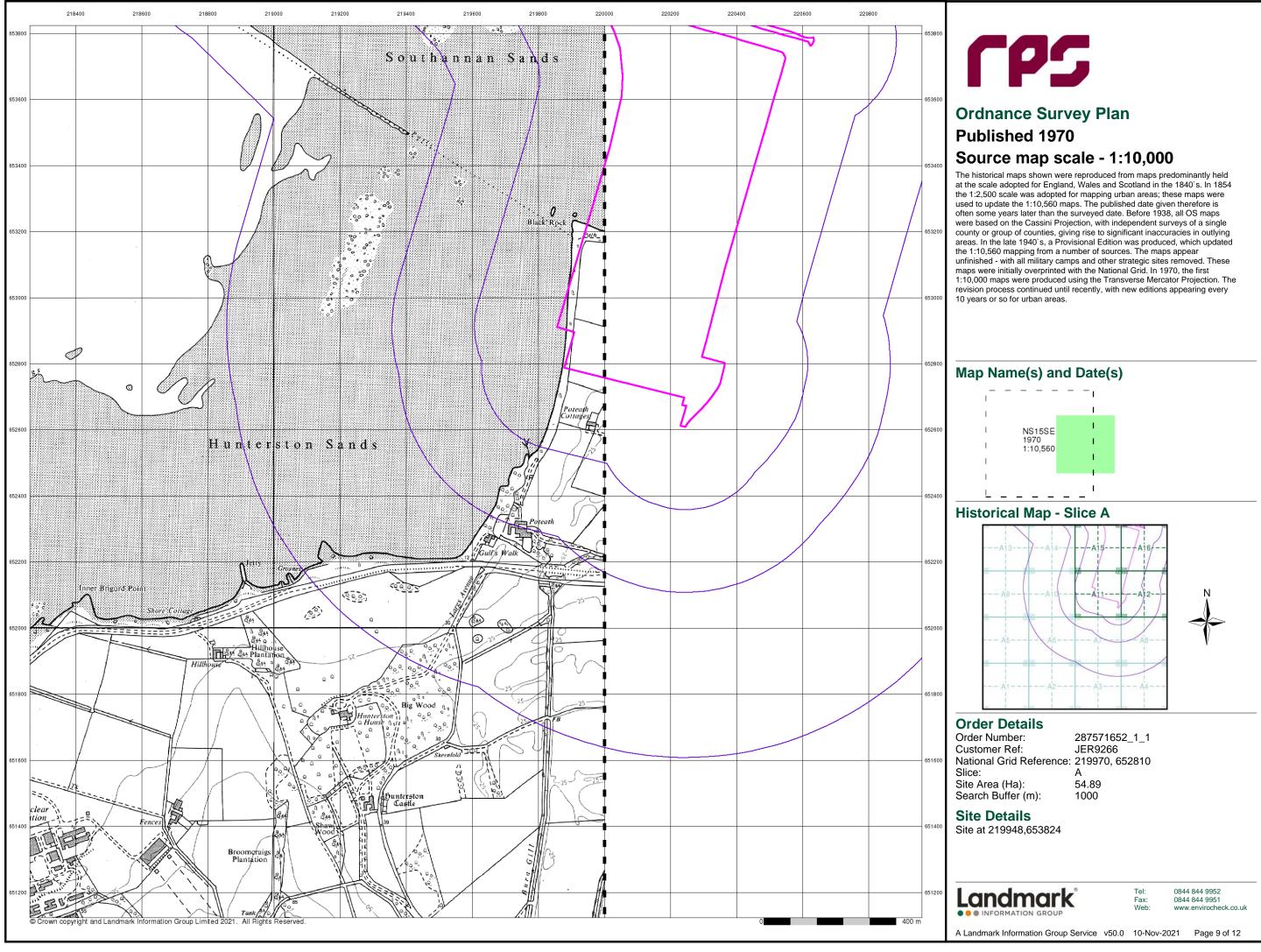




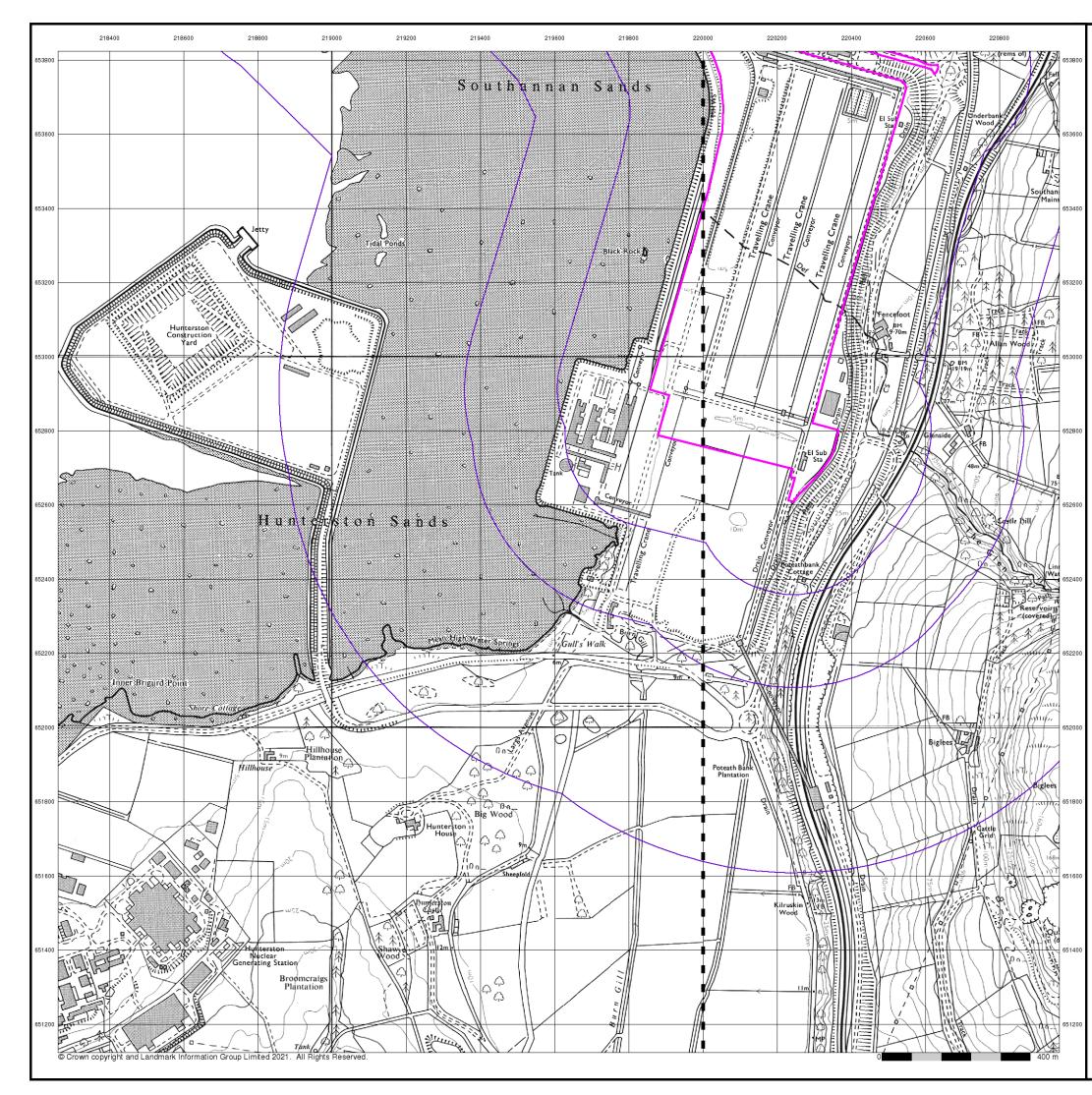


Ordnance Survey Plan Published 1957 - 1958 Source map scale - 1:10,000



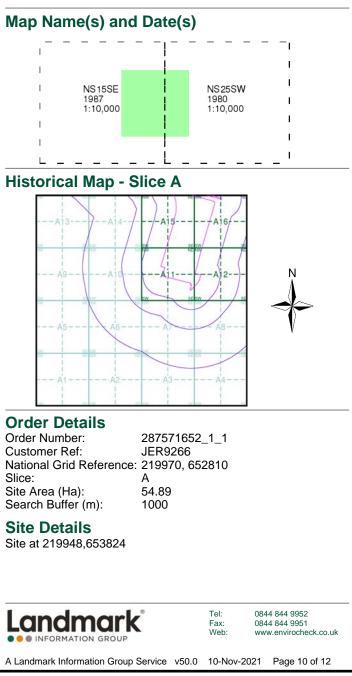


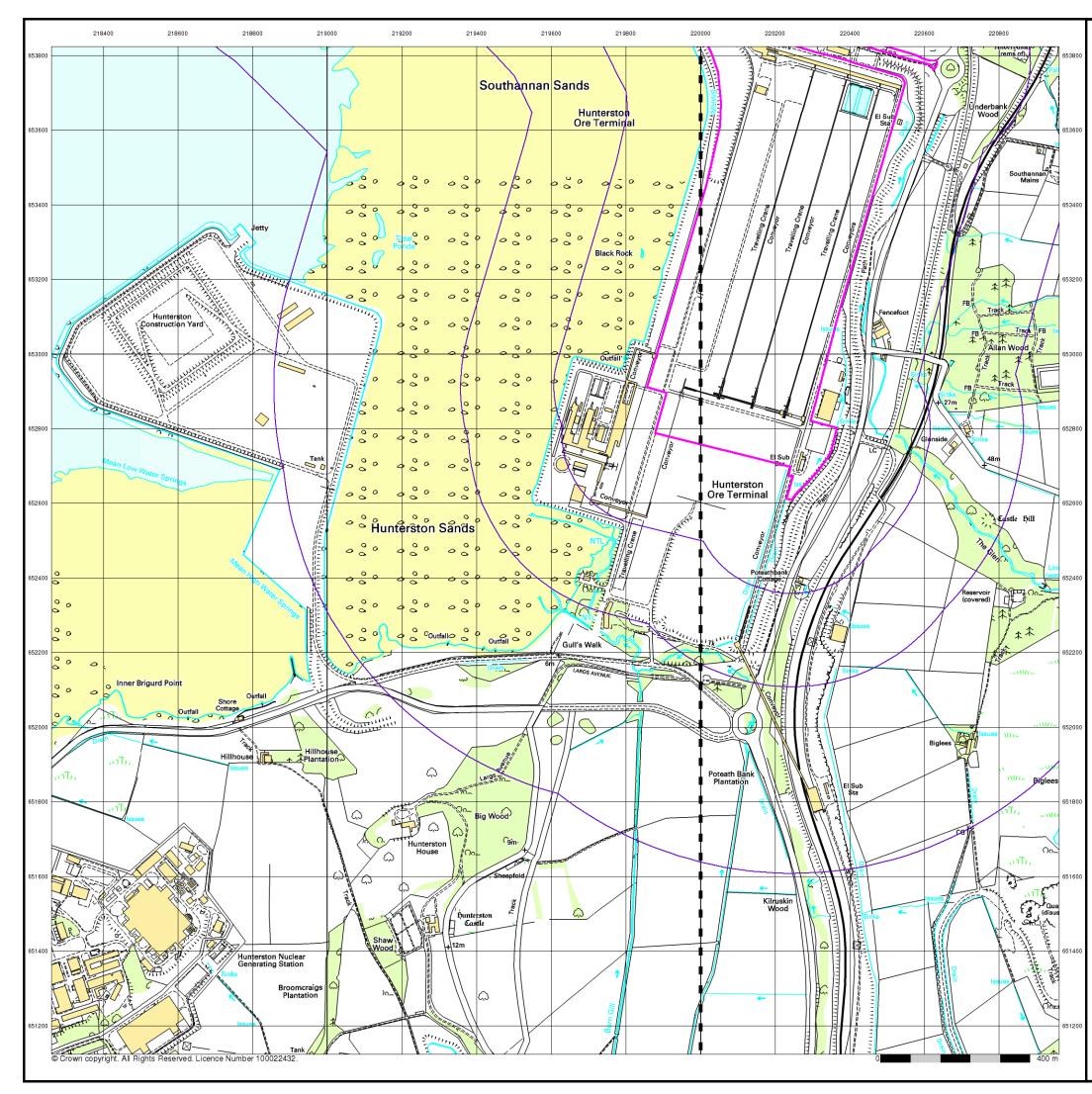






Ordnance Survey Plan Published 1980 - 1987 Source map scale - 1:10,000





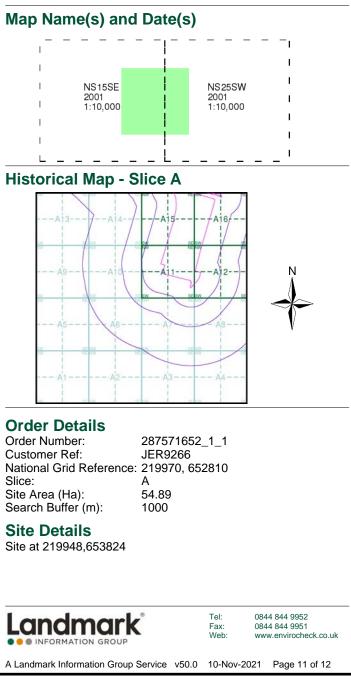


10k Raster Mapping

Published 2001

Source map scale - 1:10,000

The historical maps shown were produced from the Ordnance Survey's 1:10,000 colour raster mapping. These maps are derived from Landplan which replaced the old 1:10,000 maps originally published in 1970. The data is highly detailed showing buildings, fences and field boundaries as well as all roads, tracks and paths. Road names are also included together with the relevant road number and classification. Boundary information depiction includes county, unitary authority, district, civil parish and constituency.







Street View

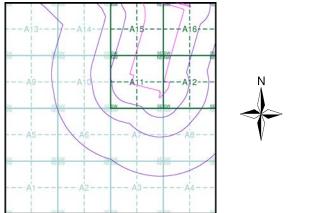
Published 2021

Source map scale - 1:10,000

Street View is a street-level map for the whole of Great Britain produced by the Ordnance Survey. These maps are provided at a nominal scale of 1:10,000

Map Name(s) and Date(s)

Street View Map - Slice A



Order Details

Order Number: Customer Ref: National Grid Reference: 219970, 652810 Slice: Site Area (Ha): Search Buffer (m):

287571652_1_1 JER9266 А 54.89 1000

Site Details Site at 219948,653824



Tel: Fax: Web:

Historical Mapping Legends

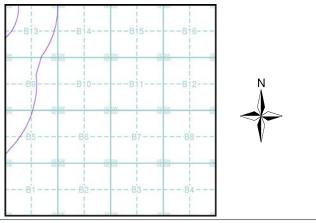
Ordnance Survey	County Series 1:10,5	60 Ore	dnance Surve	y Plan 1	:10,000		1:10,000 Ras	ster Mapp	ping
Gravel Pit	Sand Pit Pits	r Europe	Chalk Pit, Clay Pit or Quarry	0 0 0 0 0 0 0 0 0 0 0 0 0 0 0 0 0 0 0	ç Gravel Pit		Gravel Pit		Refuse tip or slag heap
C Quarry	Shingle	ard	Sand Pit	,\. 	 Disused Pit or Quarry 		Rock		Rock (scattered)
م	Reeds	irsh	Refuse or Slag Heap		Lake, Loch or Pond		Boulders	~ ~ ~ ~ ~ ~ ~ ~ ~ ~ ~ ~ ~ ~ ~ ~ ~ ~ ~	Boulders (scattered)
4 2 5 4 5 4 5 4 5 4 5 5 4 5 5 6 5 6 5 6 5 6			Dunes	°°°°	Boulders	, , , , , , , , , , , , , , , , , , ,	Shingle	Mud	Mud
Mixed Wood D	eciduous Brushwood	* * *	Coniferous Trees	$\Diamond \circ \Diamond \diamond$	Non-Coniferous Trees	Sand	Sand		Sand Pit
		ې م م	Drchard 00_	Scrub	אן Coppice	1111111	Slopes	لالدلدلدل	Top of cliff Underground
Fir	Furze Rough Pasture	iî îî e	Bracken SMU	Heath '	、」,,,Rough Grassland		General detail Overhead detail		detail Narrow gauge railway
Arrow denotes	م Trigonometrica Station	<u>_</u> ۴	Marsh 、、、V///	Reeds	<u>ے ب</u> ے Saltings		Multi-track railway		Single track railway
🕂 Site of Antiquiti	es 🔹 🛧 Bench Mark	E	Direct	tion of Flow of V	Nater		County boundary (England only) District, Unitary,	•••••	Ci∨il, parish o community boundary
Pump, Guide P Signal Post • 285 Surface Level	ost, Well, Spring, Boundary Post		Əlasshouse		Sand		Metropolitan, London Borough boundary		Constituency boundary
Sketched Contour	Instrumental Contour		Sloping Masonry	Pylon — — — · Pole	Electricity Transmission Line	۵ ^۵ **	Area of wooded vegetation Non-coniferous	۵۵ ۵۵	Non-conifero trees Coniferous
Main Roads	Minor Roads		Embankme		- Standard Gauge	© ♠	trees (scattered)		
Sunken Roa		ad⊔.	//	·····		* ج ج	trees (scattered)	<u>A</u>	tree Coppice
Road over Railway	Railway ov River	Road''' ' Under er	'' Road // Leve Over Crossi	el \\ Foot ing Bridge		ት	Orchard Rough		or Osiers
Railway over	er	sing	-+ + + +	 	→ Narrow Gauge	ູນາໄມ 	Grassland		Heath Marsh, Salt
Road over	nal / Road over		 Geographical Cou Administrative Co or County of City 	ounty, County B	Borough	00-	Water feature	-3 <u>V</u> i∠ ←	Marsh or Re
Road over			Municipal Boroug Burgh or District	gh, Urban or Ru Council	·	MHW(S)	Mean high	< MLW(S)	Mean low
// Stream	ndary (Geographical)		Civil Parish Shown alternately w	ot coincident with a	other boundaries		water (springs) Telephone line	-••-	water (spring Electricity transmission
_	i∨il Parish Boundary	BP, BS B	oundary Post or Stone	Pol Sta I	Police Station	~	(where shown) Bench mark	٨	(with poles) Triangulatior
	ve County & Civil Parish Bounda	y ch ci	hurch lub House	PO F	Post Office Public Convenience	BM 123.45 m	(where shown) Point feature	Δ	station Pylon, flare s
Co. Boro. Bdy.	ough Boundary (England) gh Boundary (Scotland)	FB FC	re Engine Station oot Bridge	SB S	Public House Signal Box	•	(e.g. Guide Post or Mile Stone)	\boxtimes	or lighting to
County Bur		Fn Fo	buntain	Spr S	Spring	•	Site of (antiquity)	******	0
Co. Burgh Bdy. ^y	t Boundary	GP G	uide Post ile Post	тсв	Telephone Call Box Telephone Call Post	•	Site of (antiquity)		Glasshouse

rps

Historical Mapping & Photography included:

Mapping Type	Scale	Date	Pg
Ayrshire	1:10,560	1857 - 1858	2
Argyllshire	1:10,560	1869	3
Argyllshire	1:10,560	1897	4
Ayrshire	1:10,560	1897	5
Ayrshire	1:10,560	1911 - 1912	6
Argyllshire	1:10,560	1938	7
Ordnance Survey Plan	1:10,000	1958	8
Ordnance Survey Plan	1:10,000	1980	9
10K Raster Mapping	1:10,000	2001	10
Street View	Variable		11

Historical Map - Slice B

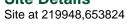


Order Details

Order Number: Customer Ref: National Grid Reference: 221210, 653090 Slice: Site Area (Ha): Search Buffer (m):

287571652_1_1 JER9266 В 54.89 1000

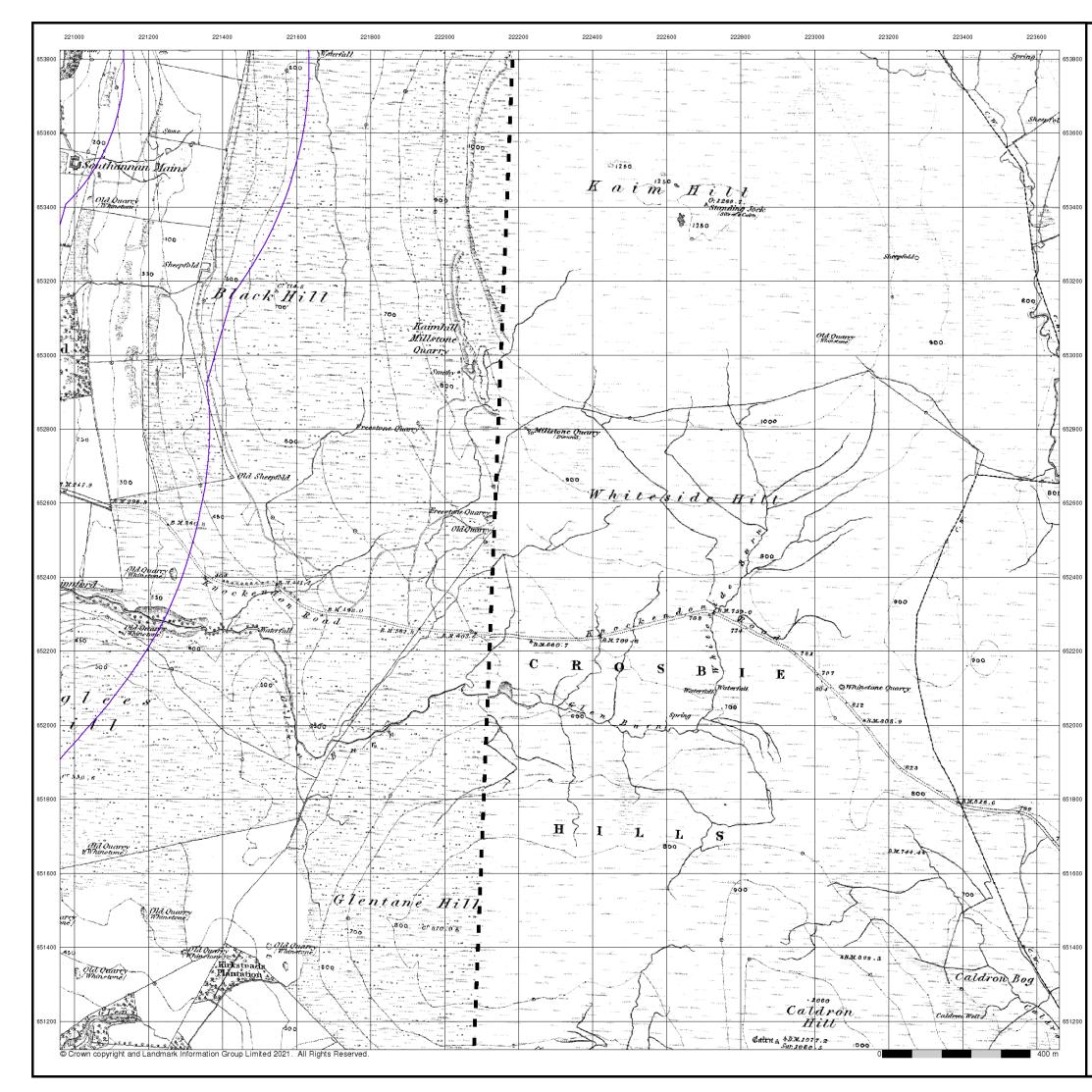






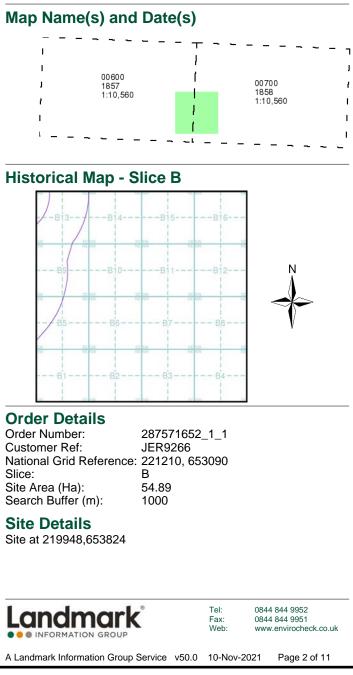
0844 844 9952 0844 844 9951 www.envirocheck.co.uk

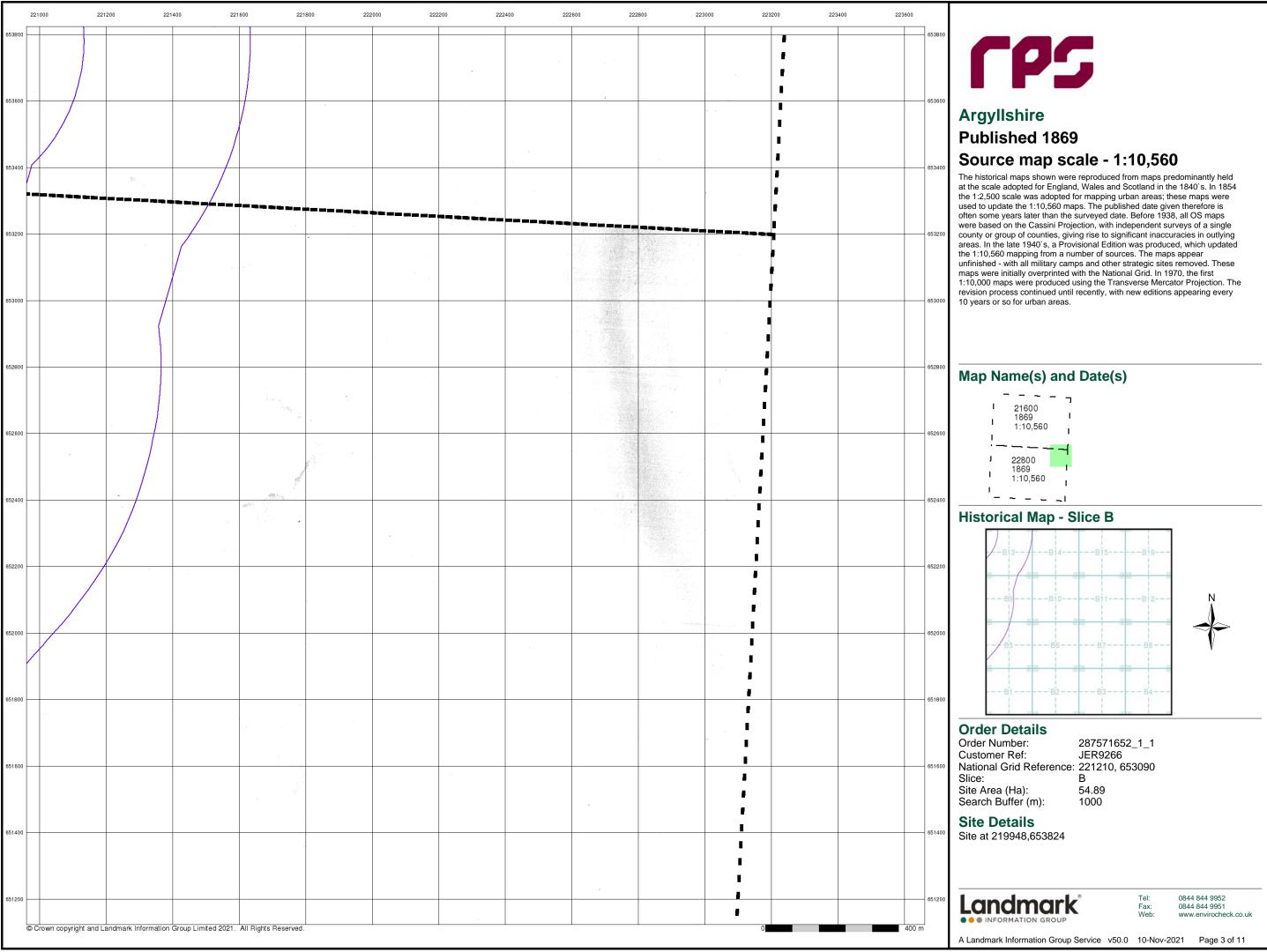
Tel: Fax: Web:



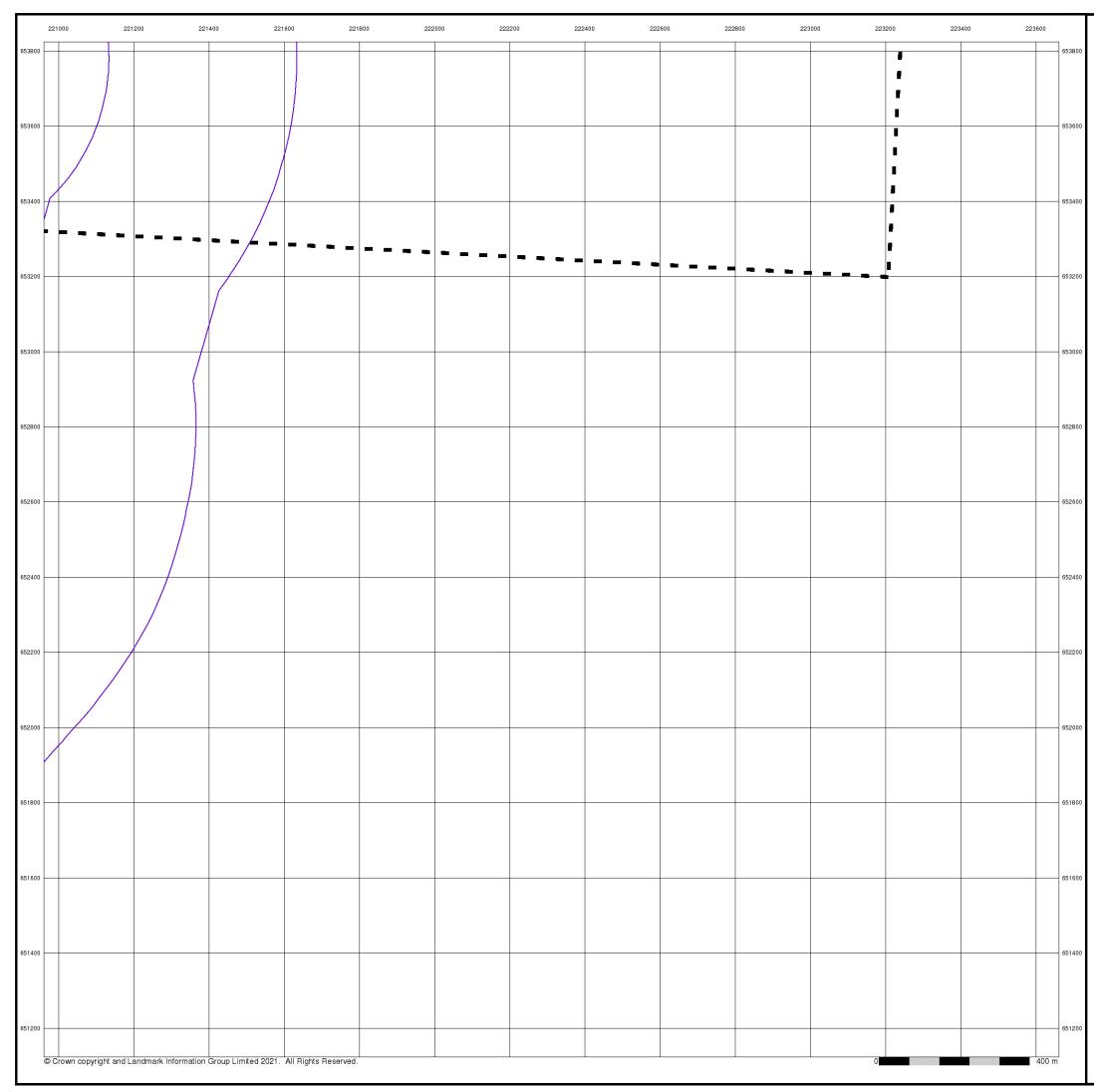


Ayrshire Published 1857 - 1858 Source map scale - 1:10,560












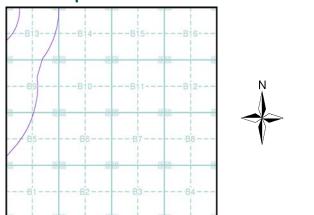
Argyllshire Published 1897 Source map scale - 1:10,560

The historical maps shown were reproduced from maps predominantly held at the scale adopted for England, Wales and Scotland in the 1840's. In 1854 the 1:2,500 scale was adopted for mapping urban areas; these maps were used to update the 1:10,560 maps. The published date given therefore is often some years later than the surveyed date. Before 1938, all OS maps were based on the Cassini Projection, with independent surveys of a single county or group of counties, giving rise to significant inaccuracies in outlying areas. In the late 1940's, a Provisional Edition was produced, which updated the 1:10,560 mapping from a number of sources. The maps appear unfinished - with all military camps and other strategic sites removed. These maps were initially overprinted with the National Grid. In 1970, the first 1:10,000 maps were produced using the Transverse Mercator Projection. The revision process continued until recently, with new editions appearing every 10 years or so for urban areas.





Historical Map - Slice B



Order Details

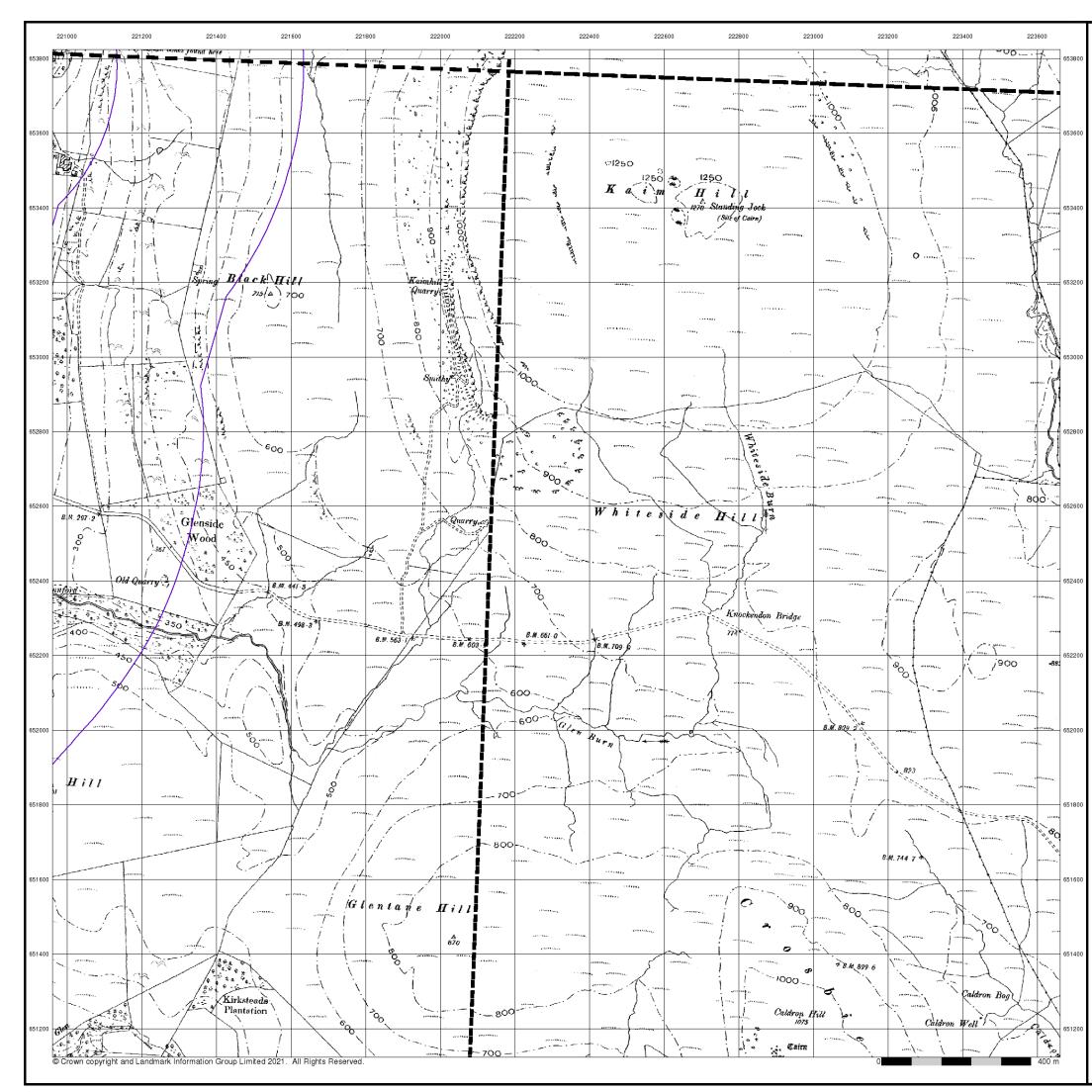
Order Number: Customer Ref: National Grid Reference: 221210, 653090 Slice: Site Area (Ha): Search Buffer (m):

287571652_1_1 JER9266 В 54.89 1000

Site Details Site at 219948,653824

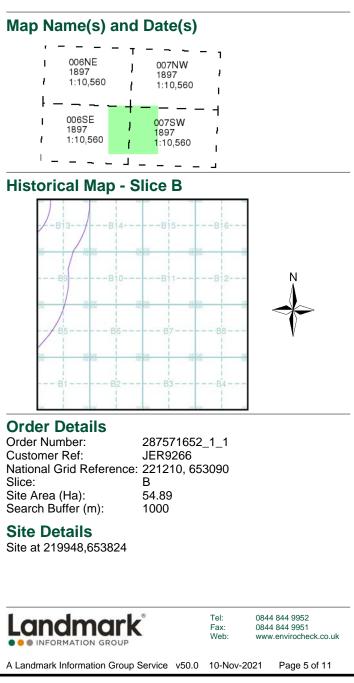


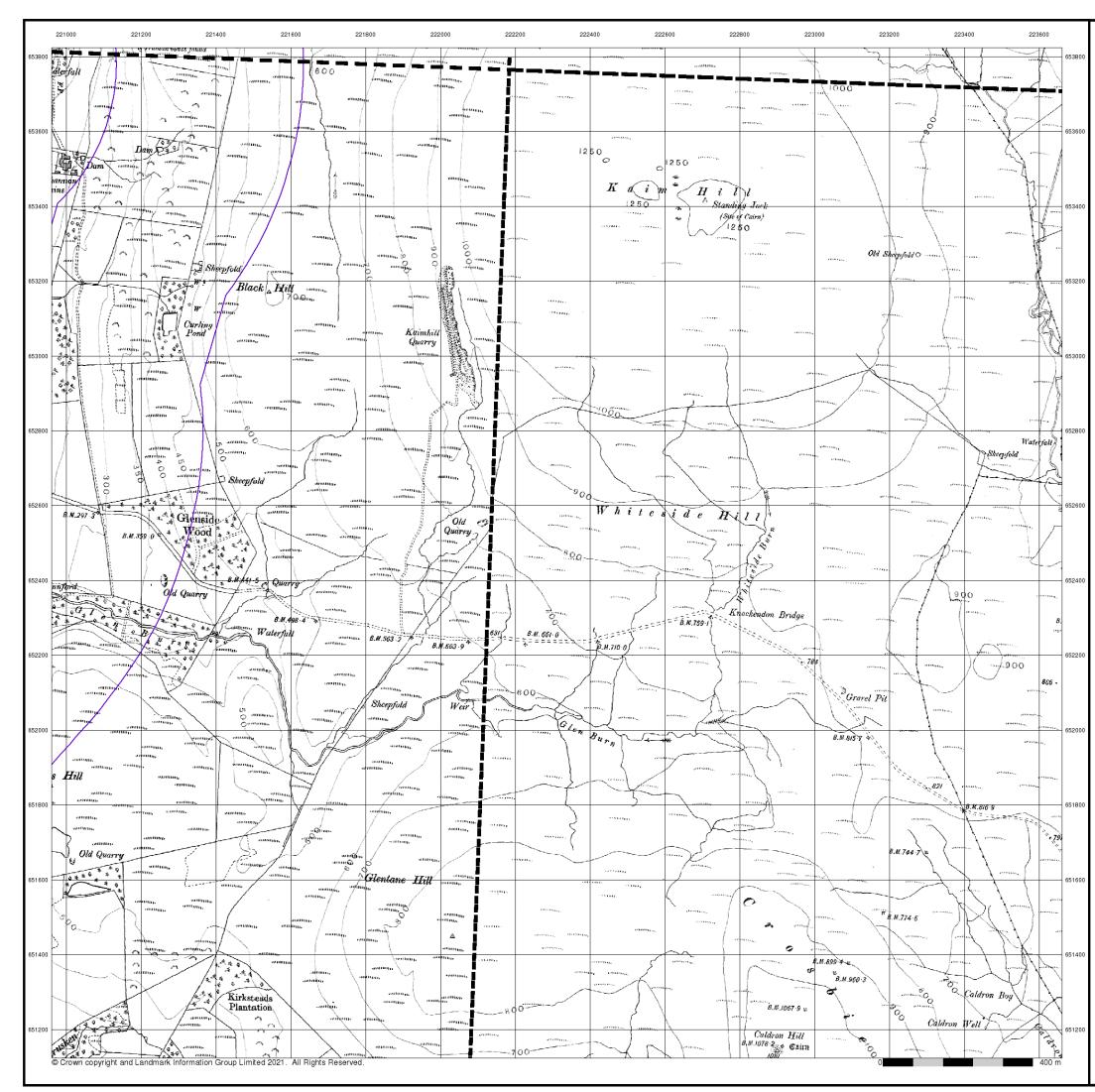
Tel: Fax: Web:





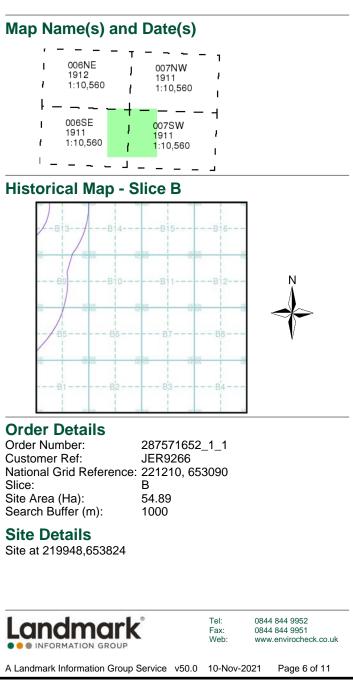
Ayrshire Published 1897 Source map scale - 1:10,560

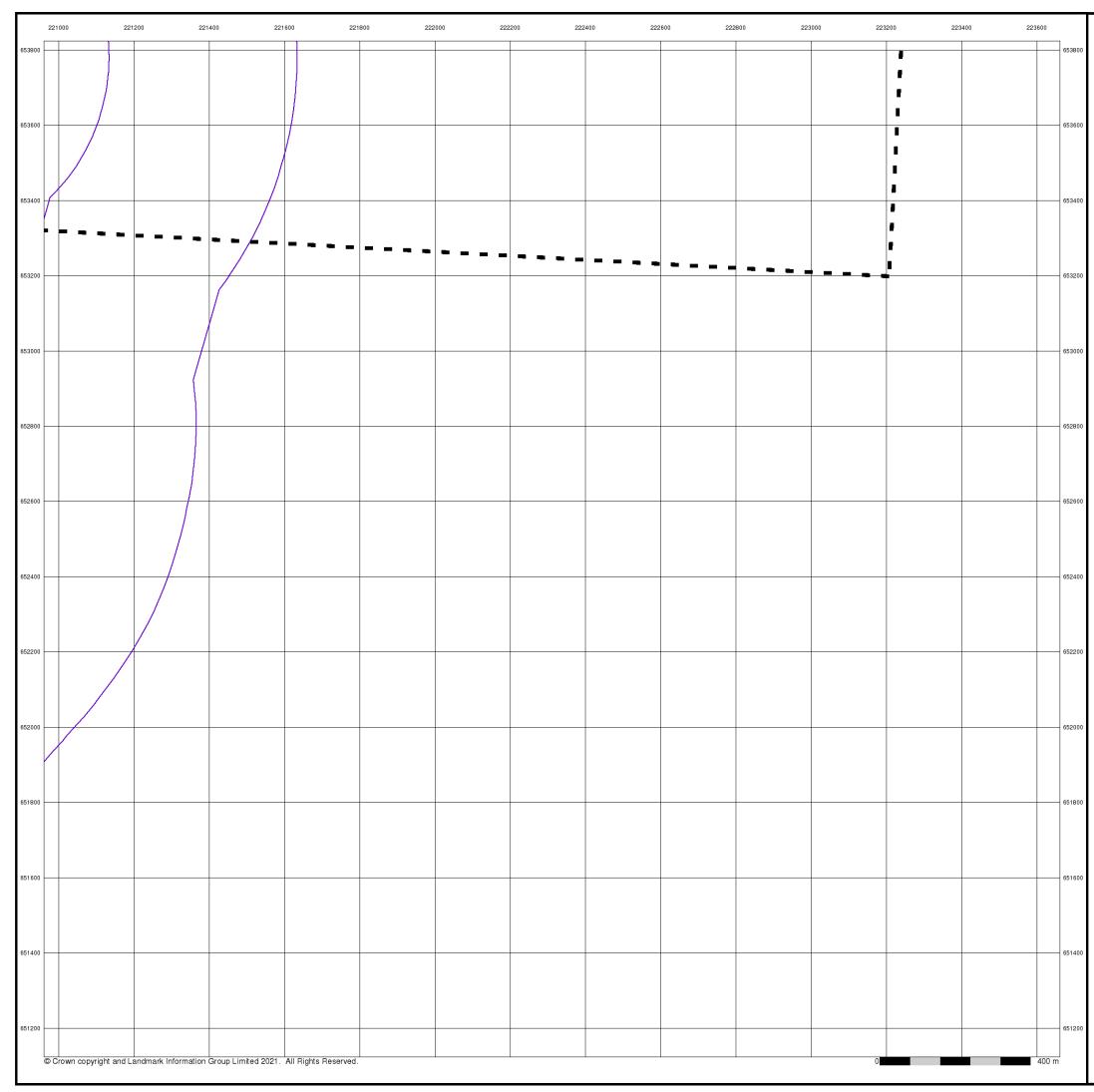






Ayrshire Published 1911 - 1912 Source map scale - 1:10,560

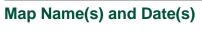


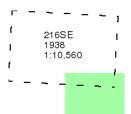





Argyllshire Published 1938 Source map scale - 1:10,560

The historical maps shown were reproduced from maps predominantly held at the scale adopted for England, Wales and Scotland in the 1840's. In 1854 the 1:2,500 scale was adopted for mapping urban areas; these maps were used to update the 1:10,560 maps. The published date given therefore is often some years later than the surveyed date. Before 1938, all OS maps were based on the Cassini Projection, with independent surveys of a single county or group of counties, giving rise to significant inaccuracies in outlying areas. In the late 1940's, a Provisional Edition was produced, which updated the 1:10,560 mapping from a number of sources. The maps appear unfinished - with all military camps and other strategic sites removed. These maps were initially overprinted with the National Grid. In 1970, the first 1:10,000 maps were produced using the Transverse Mercator Projection. The revision process continued until recently, with new editions appearing every 10 years or so for urban areas.





Historical Map - Slice B



Order Details

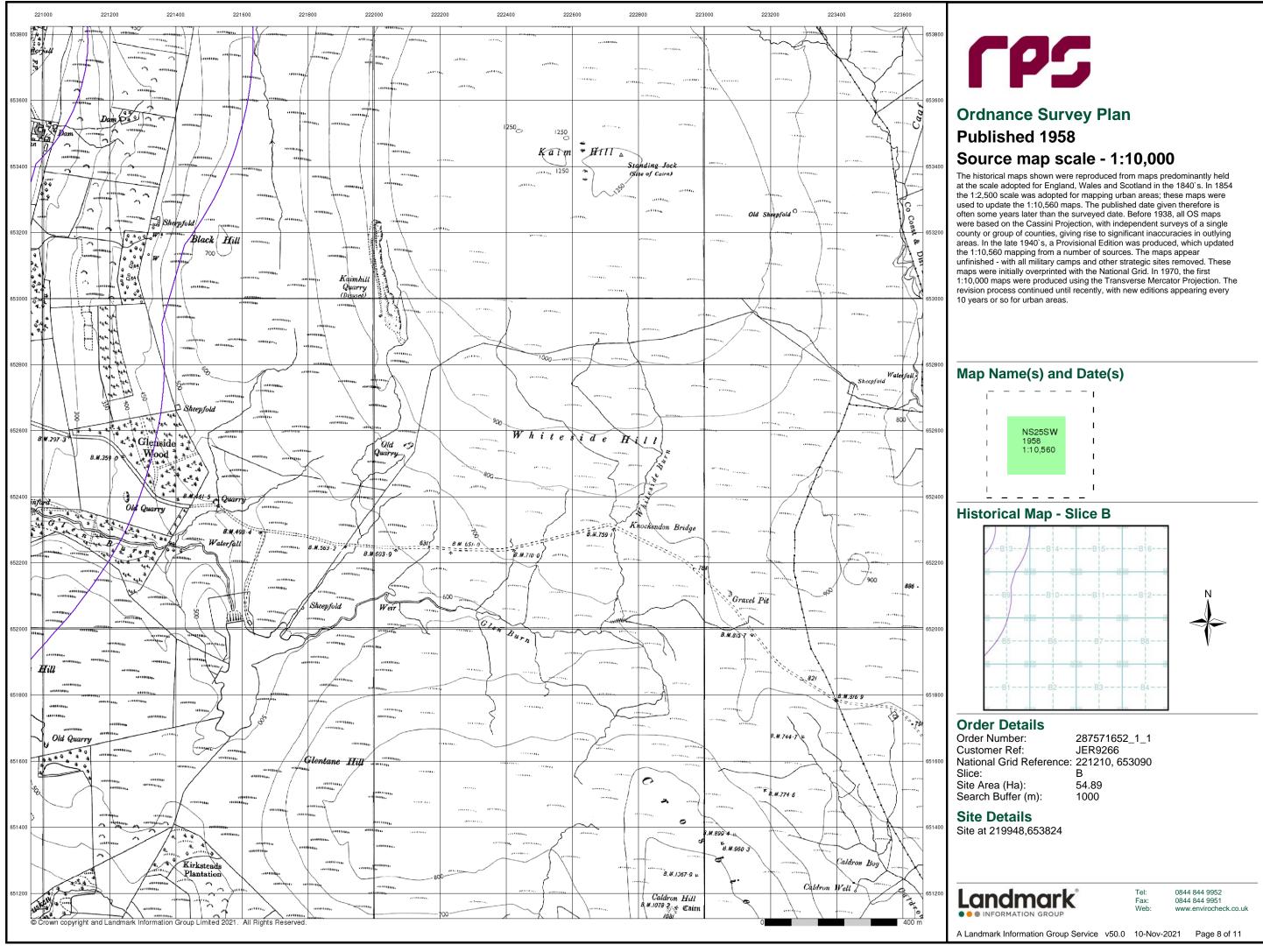
Order Number: Customer Ref: National Grid Reference: 221210, 653090 Slice: Site Area (Ha): Search Buffer (m):

287571652_1_1 JER9266 В 54.89 1000

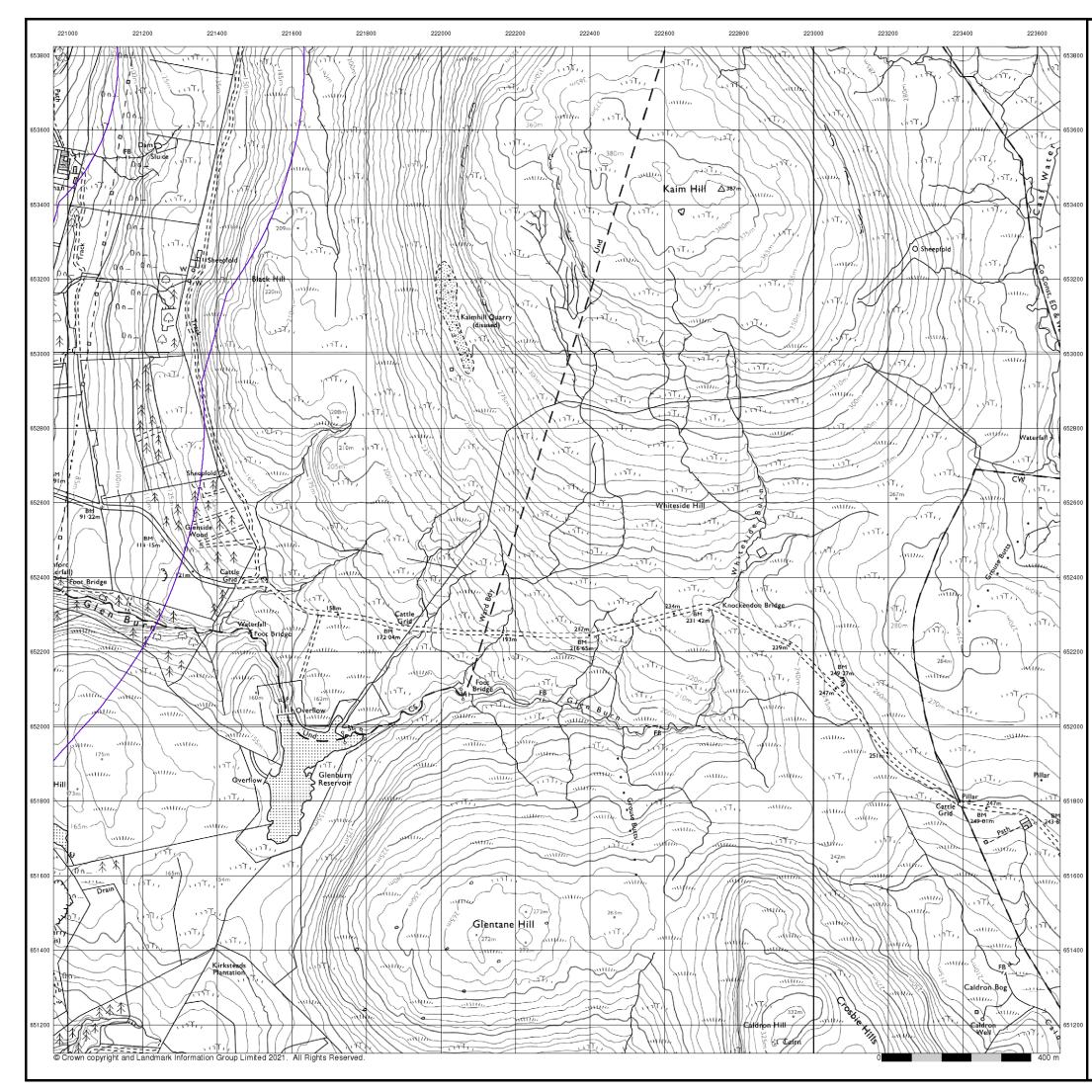
Site Details Site at 219948,653824



Tel: Fax: Web:





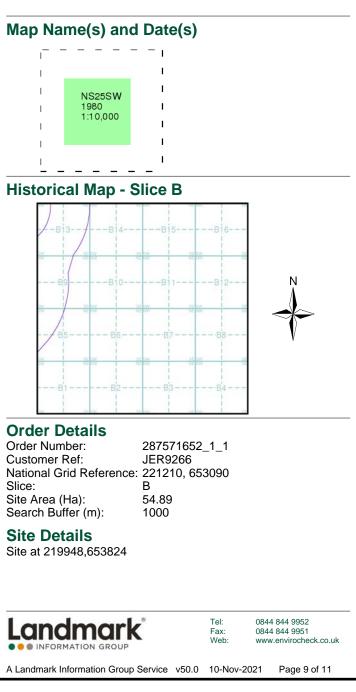


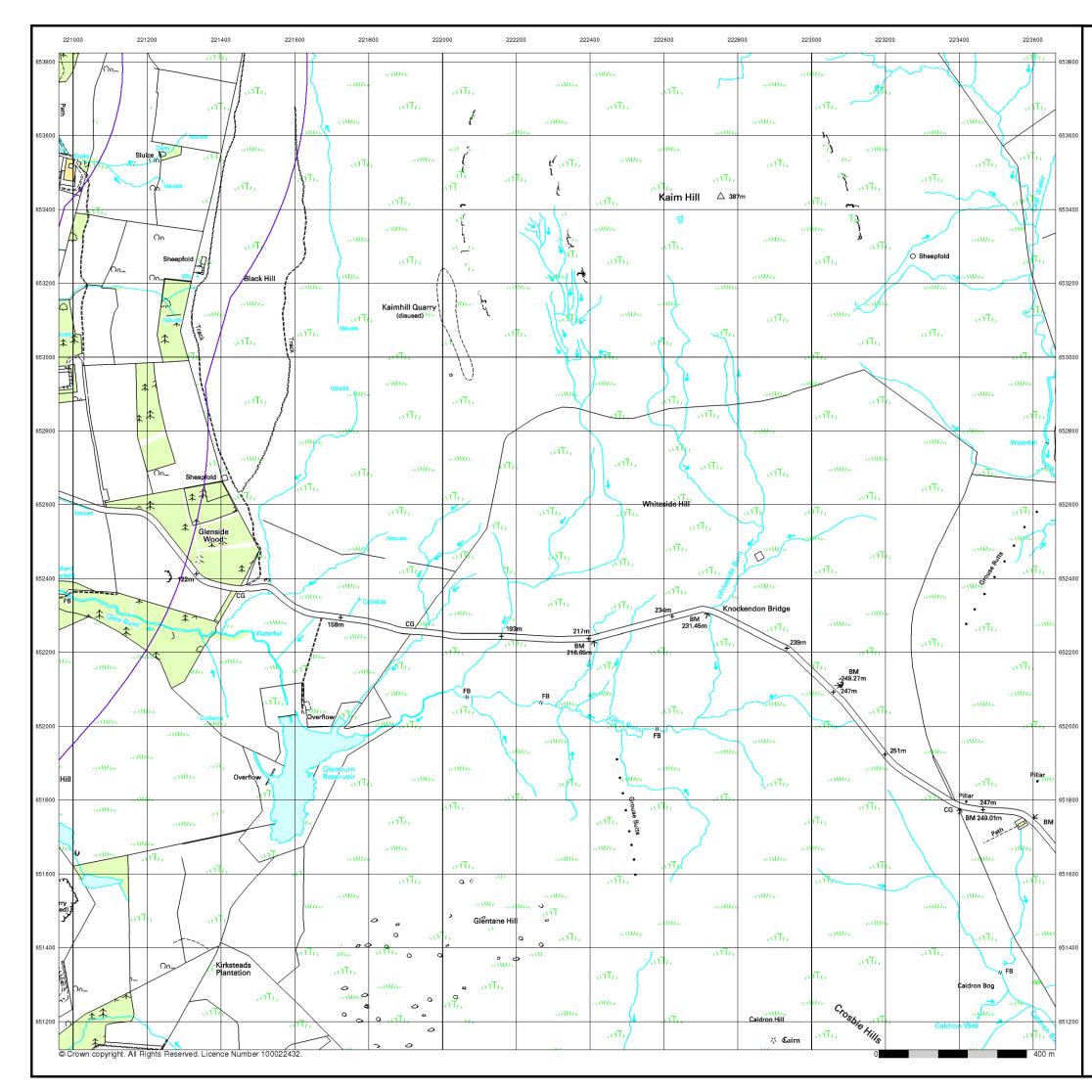


Ordnance Survey Plan

Published 1980

Source map scale - 1:10,000







10k Raster Mapping

Published 2001

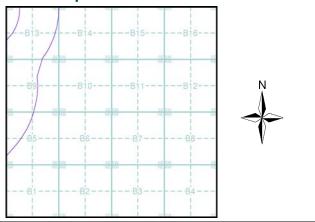
Source map scale - 1:10,000

The historical maps shown were produced from the Ordnance Survey's 1:10,000 colour raster mapping. These maps are derived from Landplan which replaced the old 1:10,000 maps originally published in 1970. The data is highly detailed showing buildings, fences and field boundaries as well as all roads, tracks and paths. Road names are also included together with the relevant road number and classification. Boundary information depiction includes county, unitary authority, district, civil parish and constituency.

Map Name(s) and Date(s)



Historical Map - Slice B



Order Details

Order Number: Customer Ref: National Grid Reference: 221210, 653090 Slice: Site Area (Ha): Search Buffer (m):

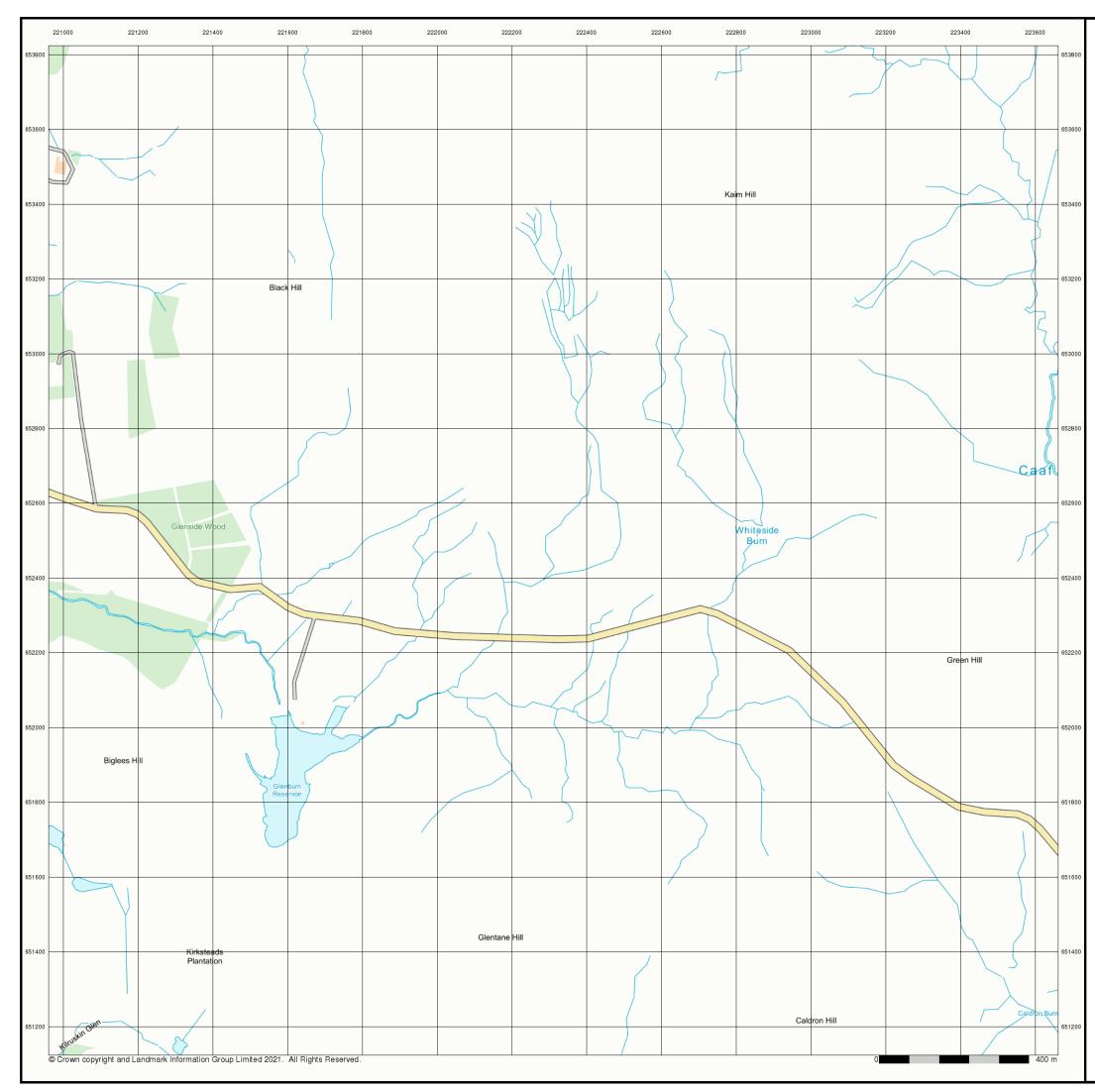
287571652_1_1 JER9266 В 54.89 1000

Site Details Site at 219948,653824



Fax: Web:

Tel:





Street View

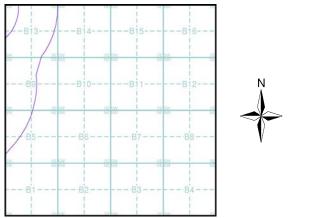
Published 2021

Source map scale - 1:10,000

Street View is a street-level map for the whole of Great Britain produced by the Ordnance Survey. These maps are provided at a nominal scale of 1:10,000

Map Name(s) and Date(s)

Street View Map - Slice B



Order Details

Order Number: Customer Ref: National Grid Reference: 221210, 653090 Slice: Site Area (Ha): Search Buffer (m):

287571652_1_1 JER9266 В 54.89 1000







Historical Mapping Legends

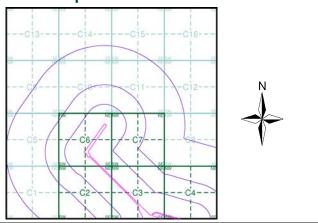
Ordnance Survey	County Series 1:10,5	60 Ore	dnance Surve	y Plan 1	:10,000		1:10,000 Ras	ster Mapp	ping
Gravel Pit	Sand Pit Pits	r Europe	Chalk Pit, Clay Pit or Quarry	0 0 0 0 0 0 0 0 0 0 0 0 0 0 0 0 0 0 0	ç Gravel Pit		Gravel Pit		Refuse tip or slag heap
C Quarry	Shingle	ard	Sand Pit	,\. 	 Disused Pit or Quarry 		Rock		Rock (scattered)
م	Reeds	irsh	Refuse or Slag Heap		Lake, Loch or Pond		Boulders	~ ~ ~ ~ ~ ~ ~ ~ ~ ~ ~ ~ ~ ~ ~ ~ ~ ~ ~	Boulders (scattered)
4 2 5 4 5 4 5 4 5 4 5 5 4 5 5 6 5 6 5 6 5 6			Dunes	°°°°	Boulders	, , , , , , , , , , , , , , , , , , ,	Shingle	Mud	Mud
Mixed Wood D	eciduous Brushwood	* * *	Coniferous Trees	$\varphi \circ \varphi \phi$	Non-Coniferous Trees	Sand	Sand		Sand Pit
		ې م م	Drchard Ωo_	Scrub	אן Coppice	1111111	Slopes	لالدلدلدل	Top of cliff Underground
Fir	Furze Rough Pasture	iî îî e	Bracken SMU	Heath '	、」,,,Rough Grassland		General detail Overhead detail		detail Narrow gauge railway
Arrow denotes	م Trigonometrica Station	<u>_</u> ۴	Marsh 、、、V///	Reeds	<u>ے ب</u> ے Saltings		Multi-track railway		Single track railway
🕂 Site of Antiquiti	es 🔹 🛧 Bench Mark	E	Direct	tion of Flow of V	Nater		County boundary (England only) District, Unitary,	•••••	Ci∨il, parish o community boundary
Pump, Guide P Signal Post • 285 Surface Level	ost, Well, Spring, Boundary Post		Əlasshouse		Sand		Metropolitan, London Borough boundary		Constituency boundary
Sketched Contour	Instrumental Contour		Sloping Masonry	Pylon — — — · Pole	Electricity Transmission Line	۵ ^۵ **	Area of wooded vegetation Non-coniferous	۵۵ ۵۵	Non-conifero trees Coniferous
Main Roads	Minor Roads		Embankme		- Standard Gauge	\	trees (scattered)		
Sunken Roa		ad⊔.	//	·····		* ج ج	trees (scattered)	<u>A</u>	tree Coppice
Road over Railway	Railway ov River	Road''' ' Under er	'' Road // Leve Over Crossi	ing Bridge		ት	Orchard Rough		or Osiers
Railway over	er	sing	-+ + + +	 	→ Narrow Gauge	ູນາໄມ 	Grassland		Heath Marsh, Salt
Road over	nal / Road over		 Geographical Cou Administrative Co or County of City 	ounty, County B	Borough	00-	Water feature	-3 <u>V</u> i∠ ←	Marsh or Re
Road over			Municipal Boroug Burgh or District	gh, Urban or Ru Council	·	MHW(S)	Mean high	< MLW(S)	Mean low
// Stream	ndary (Geographical)		Civil Parish Shown alternately w	ot coincident with a	other boundaries		water (springs) Telephone line	-••-	water (spring Electricity transmission
_	i∨il Parish Boundary	BP, BS B	oundary Post or Stone	Pol Sta I	Police Station	←	(where shown) Bench mark	٨	(with poles) Triangulatior
	ve County & Civil Parish Bounda	y ch ci	hurch lub House	PO F	Post Office Public Convenience	BM 123.45 m	(where shown) Point feature	Δ	station Pylon, flare s
Co. Boro. Bdy.	ough Boundary (England) gh Boundary (Scotland)	FB FC	re Engine Station oot Bridge	SB S	Public House Signal Box	•	(e.g. Guide Post or Mile Stone)	\boxtimes	or lighting to
County Bur		Fn Fo	ountain	Spr S	Spring	•	Site of (antiquity)	******	0
Co. Burgh Bdy. ^y	t Boundary	GP G	uide Post ile Post	тсв	Telephone Call Box Telephone Call Post	•	Site of (antiquity)		Glasshouse

rps

Historical Mapping & Photography included:

Mapping Type	Scale	Date	Pg
Ayrshire	1:10,560	1857	2
Argyllshire	1:10,560	1869	3
Argyllshire	1:10,560	1897	4
Ayrshire	1:10,560	1897	5
Ayrshire	1:10,560	1911 - 1912	6
Argyllshire	1:10,560	1938	7
Ordnance Survey Plan	1:10,000	1957 - 1958	8
Ordnance Survey Plan	1:10,000	1964	9
Ordnance Survey Plan	1:10,000	1970	10
Ordnance Survey Plan	1:10,000	1980 - 1987	11
10K Raster Mapping	1:10,000	2001	12
Street View	Variable		13

Historical Map - Slice C



Order Details

Order Number: Customer Ref: JER9266 National Grid Reference: 219580, 654790 Slice: Site Area (Ha): Search Buffer (m):

287571652_1_1 С 54.89 1000

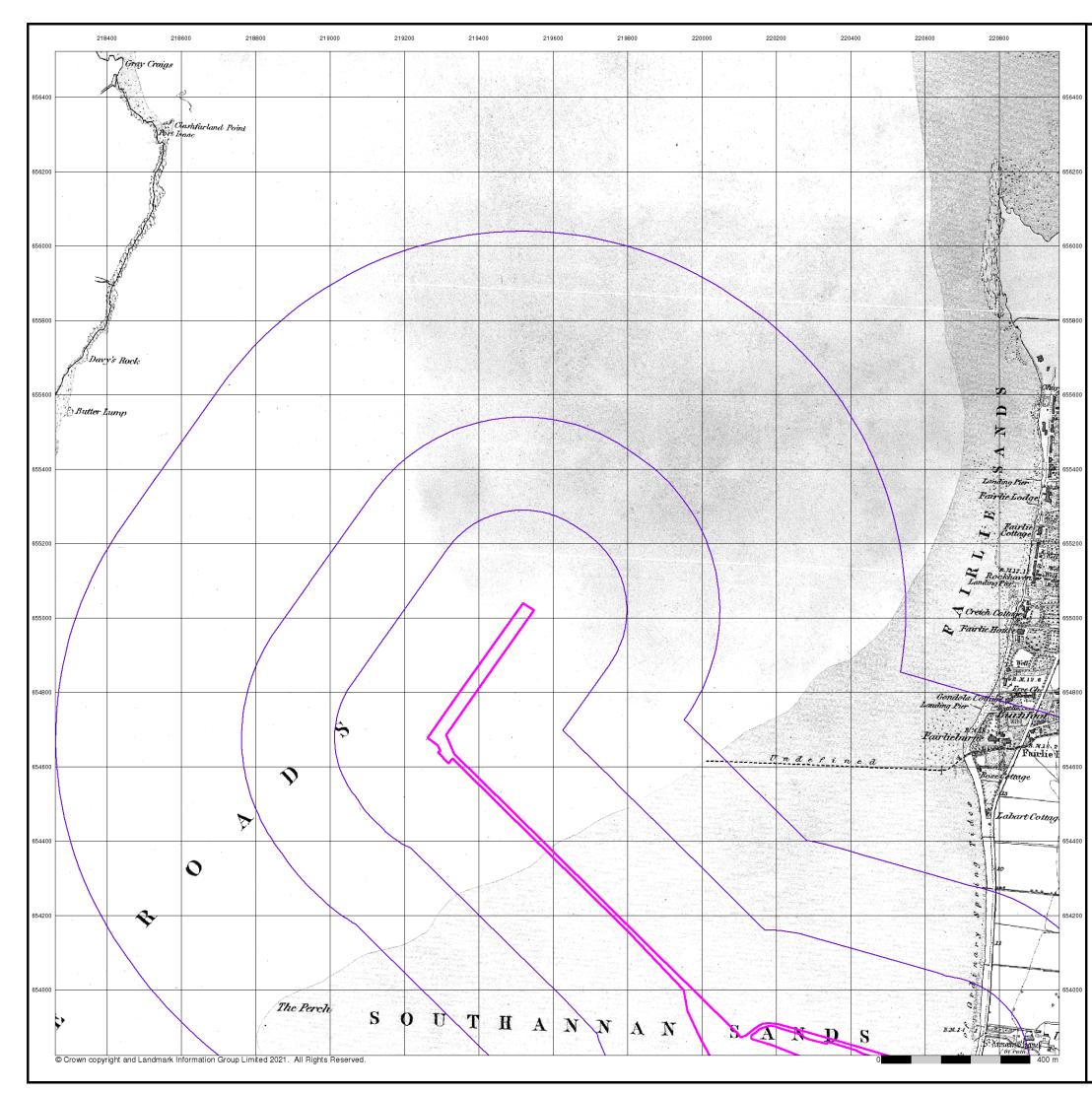




0844 844 9952 0844 844 9951

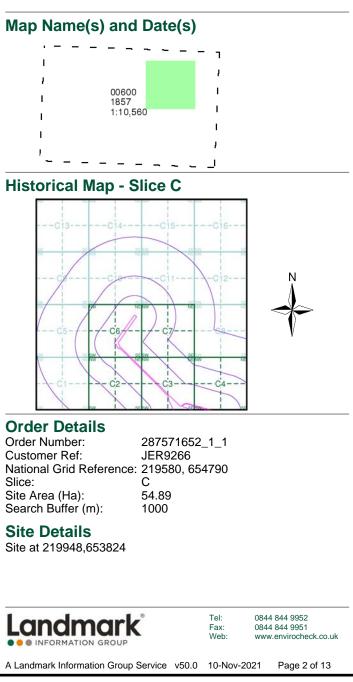
Tel: Fax: Web:


www.envirocheck.co.uk



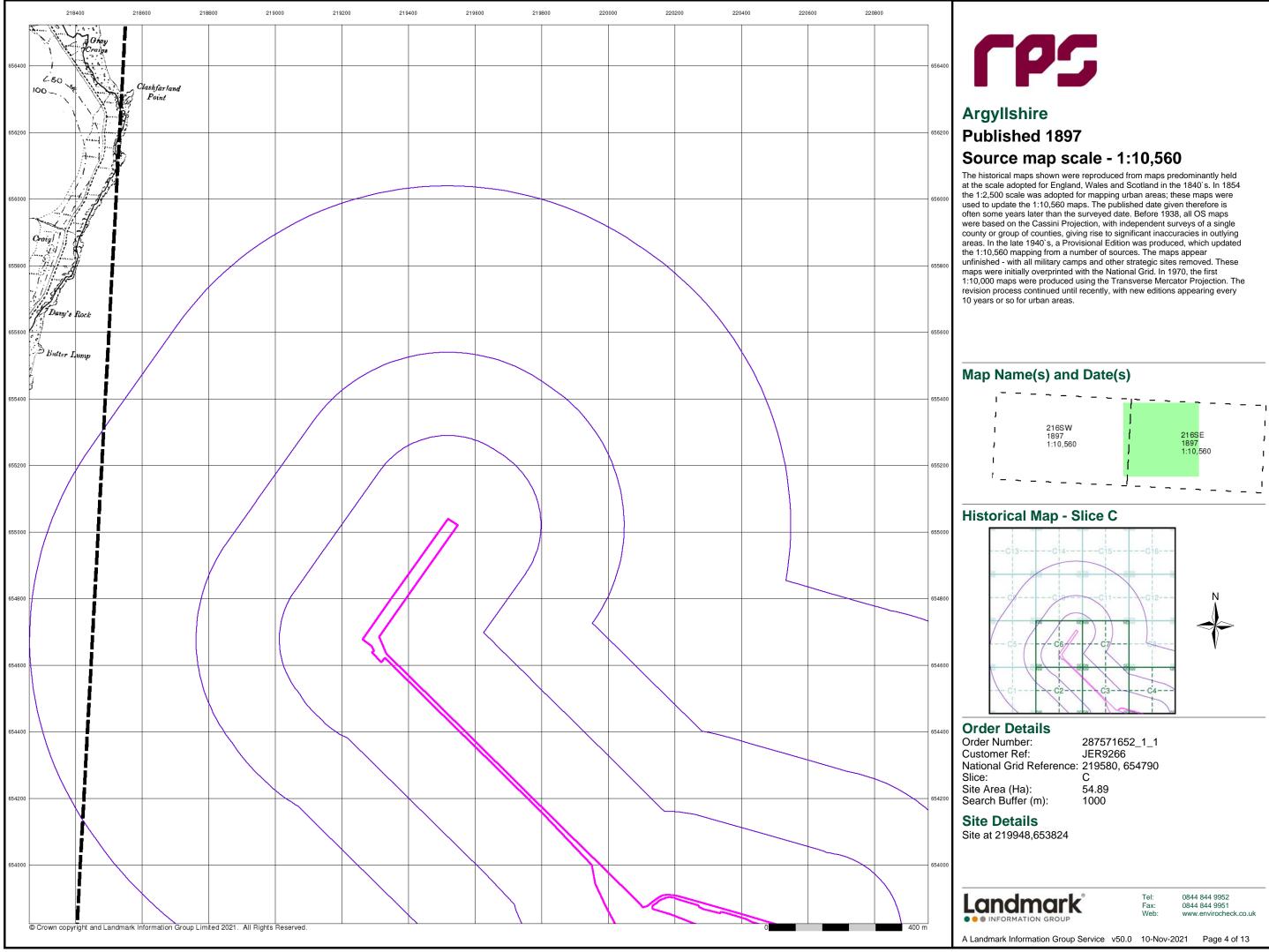


Ayrshire Published 1857 Source map scale - 1:10,560

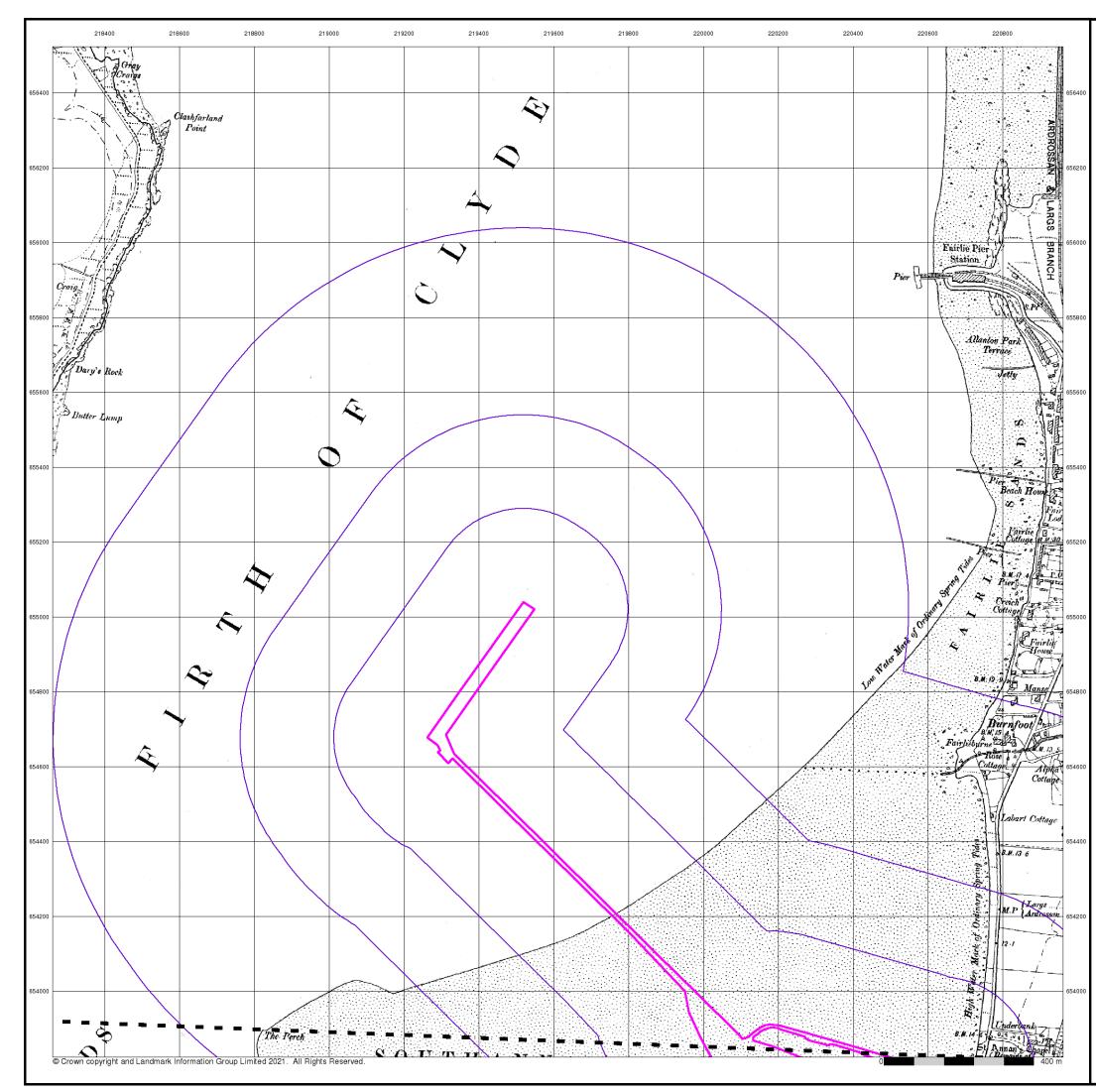








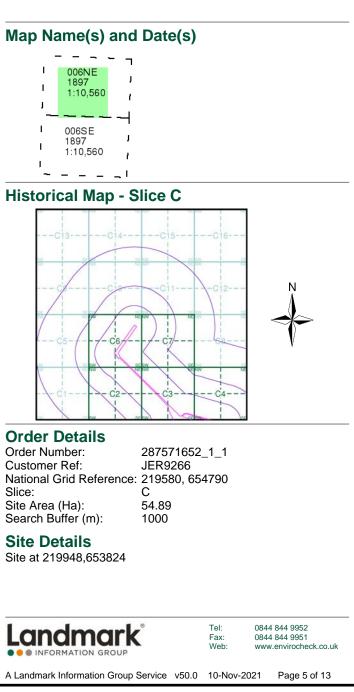


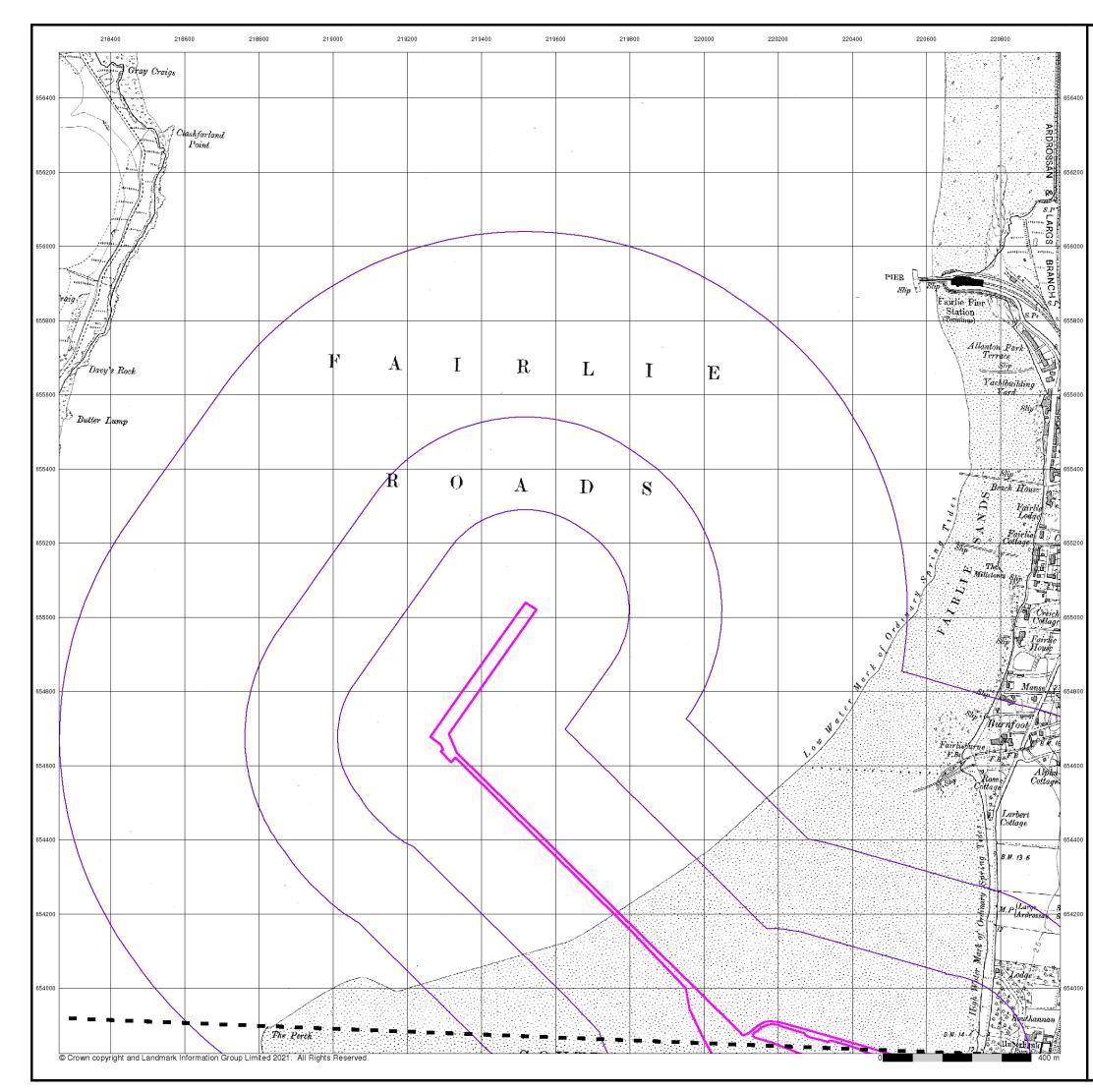




Ayrshire Published 1897 Source map scale - 1:10,560

The historical maps shown were reproduced from maps predominantly held at the scale adopted for England, Wales and Scotland in the 1840's. In 1854 the 1:2,500 scale was adopted for mapping urban areas; these maps were used to update the 1:10,560 maps. The published date given therefore is often some years later than the surveyed date. Before 1938, all OS maps were based on the Cassini Projection, with independent surveys of a single county or group of counties, giving rise to significant inaccuracies in outlying areas. In the late 1940's, a Provisional Edition was produced, which updated the 1:10,560 mapping from a number of sources. The maps appear unfinished - with all military camps and other strategic sites removed. These maps were initially overprinted with the National Grid. In 1970, the first 1:10,000 maps were produced using the Transverse Mercator Projection. The revision process continued until recently, with new editions appearing every 10 years or so for urban areas.









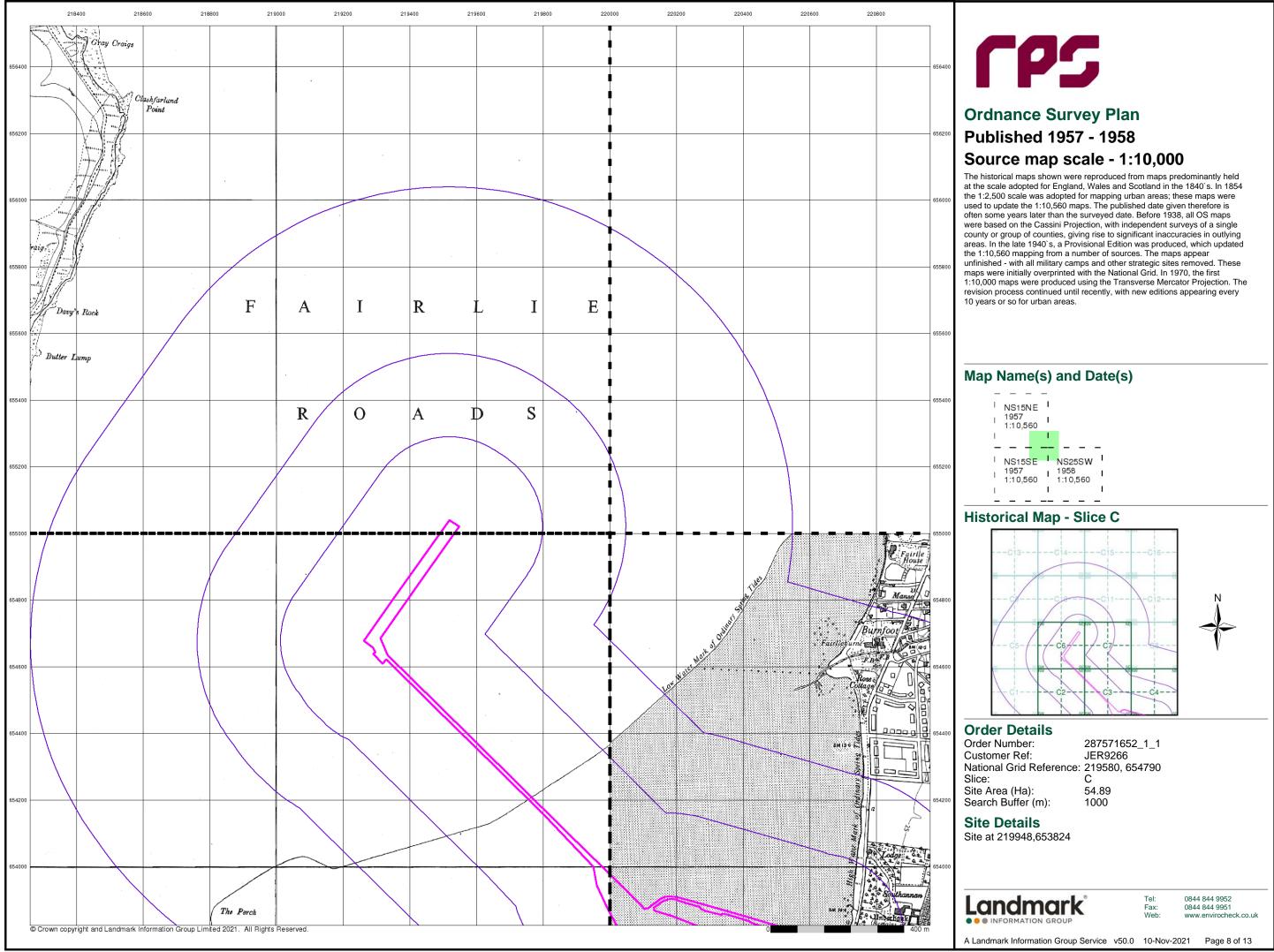
Ayrshire Published 1911 - 1912 Source map scale - 1:10,560

The historical maps shown were reproduced from maps predominantly held at the scale adopted for England, Wales and Scotland in the 1840's. In 1854 the 1:2,500 scale was adopted for mapping urban areas; these maps were used to update the 1:10,560 maps. The published date given therefore is often some years later than the surveyed date. Before 1938, all OS maps were based on the Cassini Projection, with independent surveys of a single county or group of counties, giving rise to significant inaccuracies in outlying areas. In the late 1940's, a Provisional Edition was produced, which updated the 1:10,560 mapping from a number of sources. The maps appear unfinished - with all military camps and other strategic sites removed. These maps were initially overprinted with the National Grid. In 1970, the first 1:10,000 maps were produced using the Transverse Mercator Projection. The revision process continued until recently, with new editions appearing every 10 years or so for urban areas.

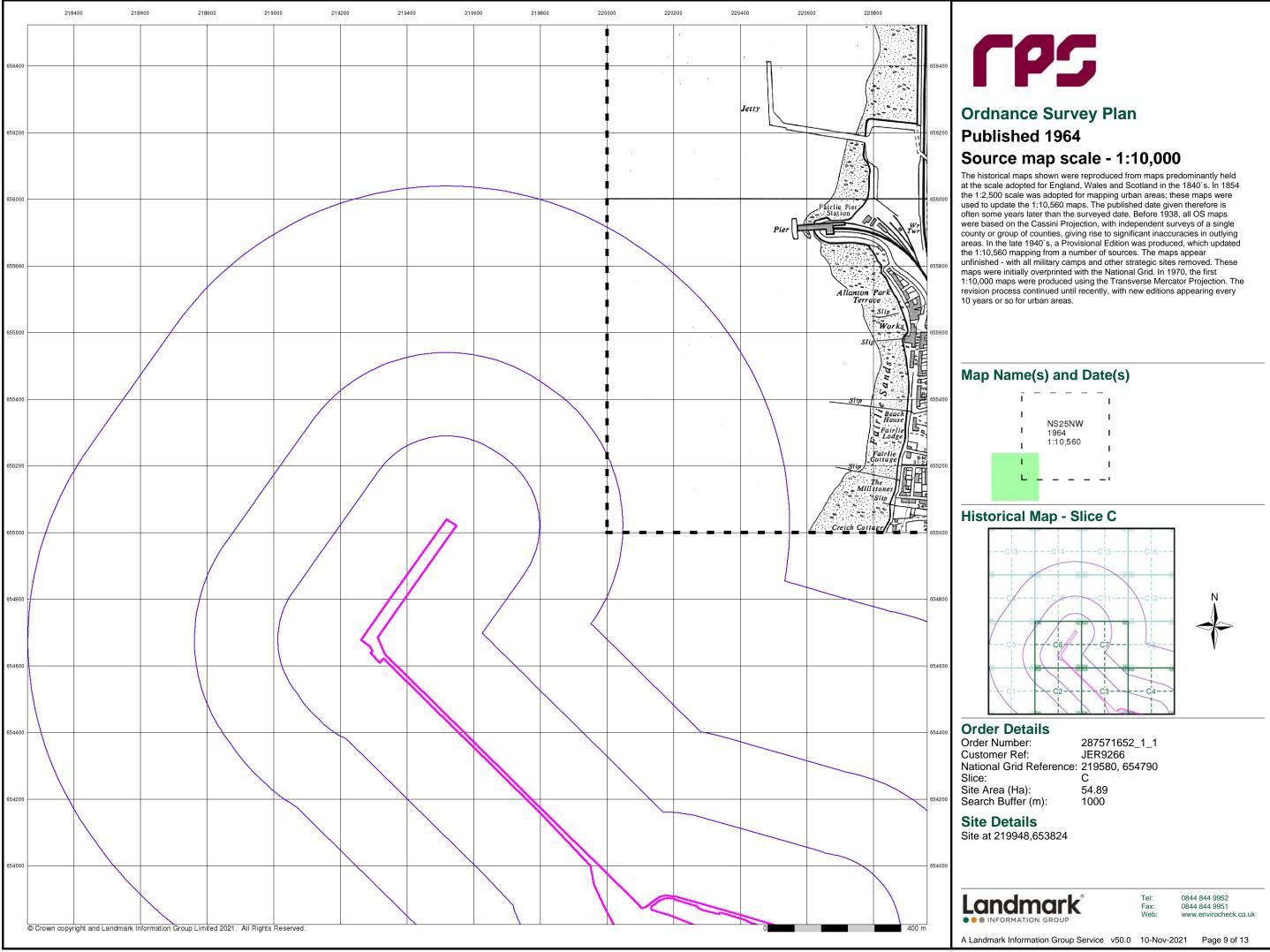




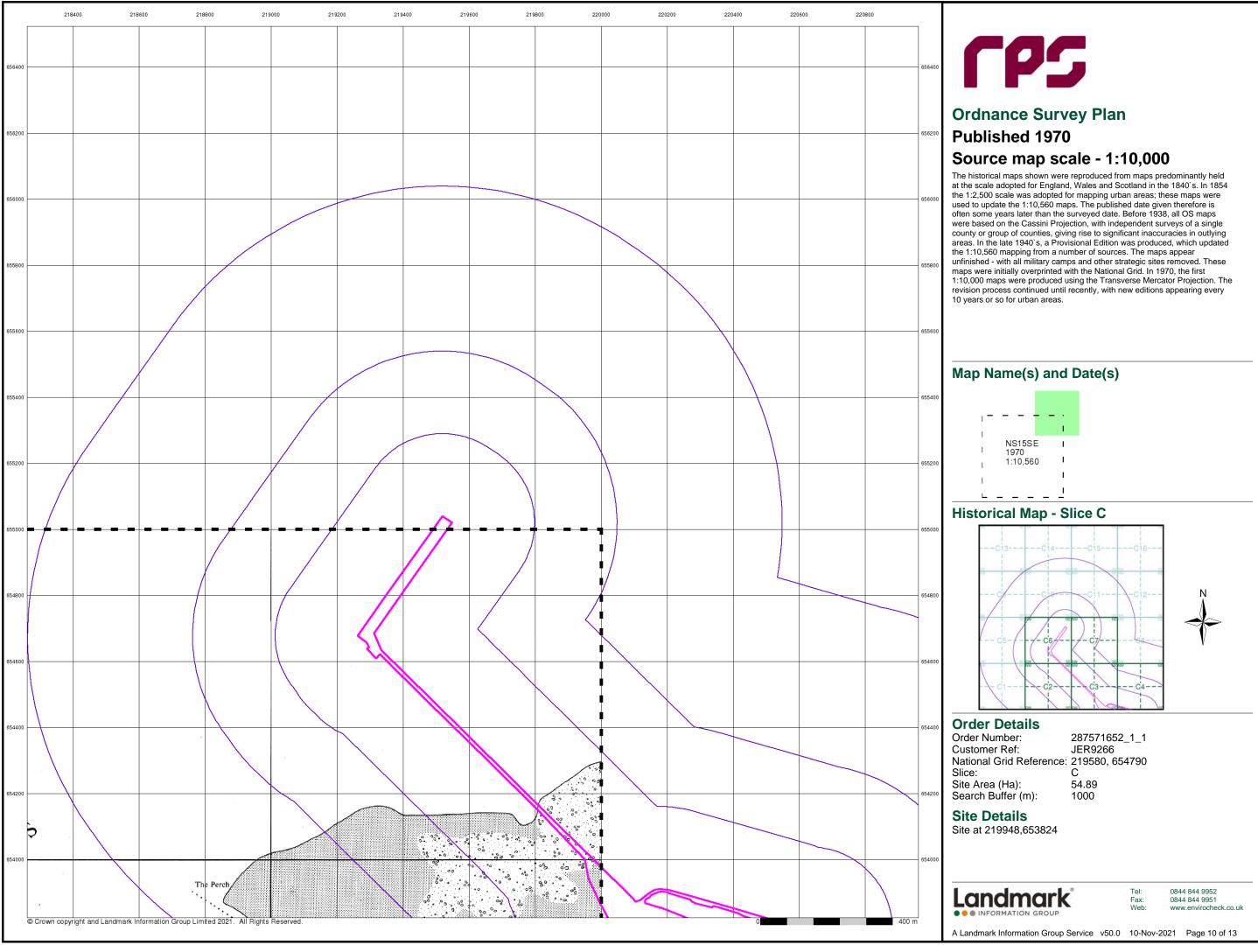




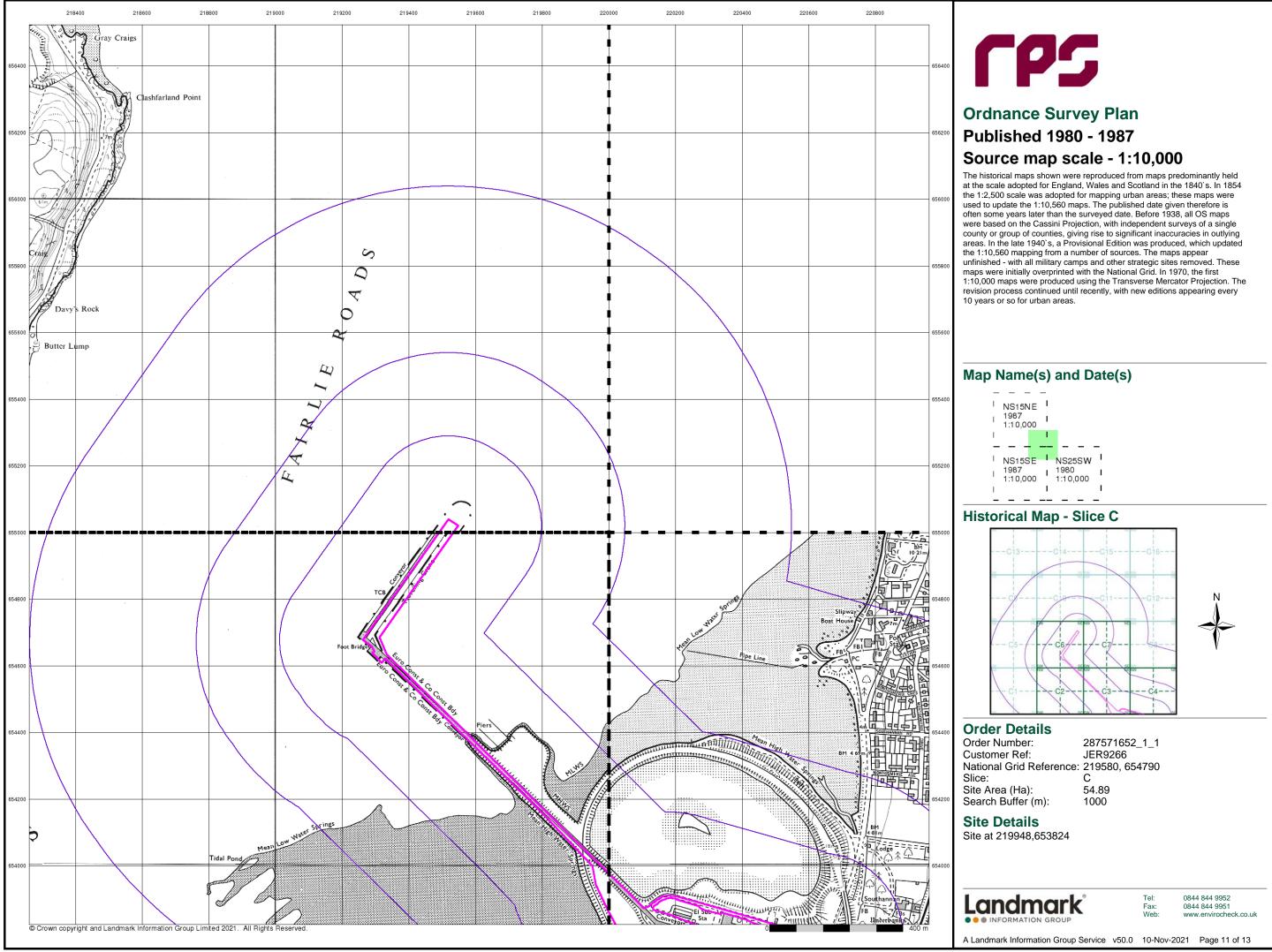


















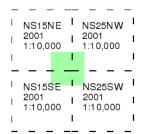
10k Raster Mapping

Published 2001

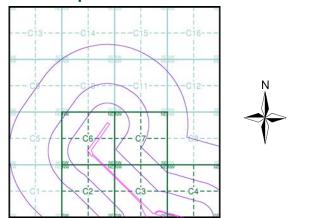
Source map scale - 1:10,000

The historical maps shown were produced from the Ordnance Survey's 1:10,000 colour raster mapping. These maps are derived from Landplan which replaced the old 1:10,000 maps originally published in 1970. The data is highly detailed showing buildings, fences and field boundaries as well as all roads, tracks and paths. Road names are also included together with the relevant road number and classification. Boundary information depiction includes county, unitary authority, district, civil parish and constituency.

Map Name(s) and Date(s)



Historical Map - Slice C



Order Details

Order Number: Customer Ref: National Grid Reference: 219580, 654790 Slice: С Site Area (Ha): Search Buffer (m):

287571652_1_1 JER9266 54.89 1000

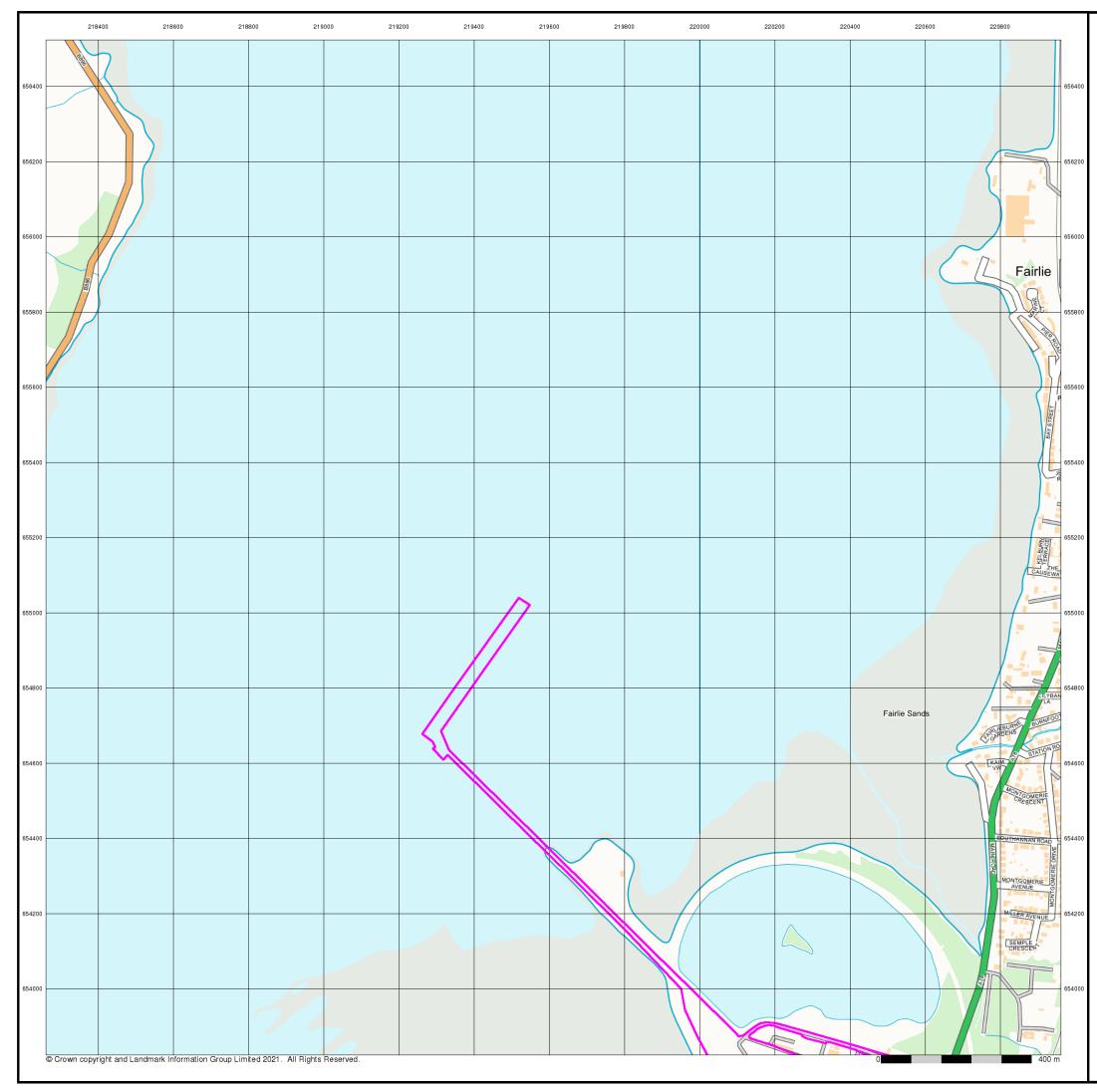
> Tel: Fax:

Web:





0844 844 9952 0844 844 9951 www.envirocheck.co.uk





Street View

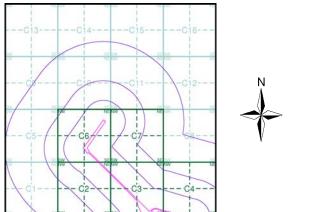
Published 2021

Source map scale - 1:10,000

Street View is a street-level map for the whole of Great Britain produced by the Ordnance Survey. These maps are provided at a nominal scale of 1:10,000

Map Name(s) and Date(s)

Street View Map - Slice C



Order Details

Order Number: Customer Ref: National Grid Reference: 219580, 654790 Slice: Site Area (Ha): Search Buffer (m):

287571652_1_1 JER9266 С 54.89 1000





Fax: Web:

Tel:

0844 844 9952 0844 844 9951 www.envirocheck.co.uk

Historical Mapping Legends

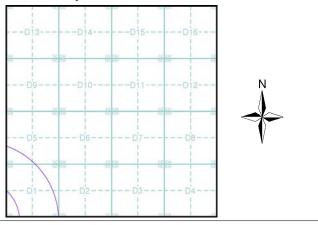
Ordnance Survey	County Series	s 1:10,560	0	rdnance Sı	irvey Plan	1:10,000		1:10,000 Ras	ster Mapp	bing
Gravel Pit	Sand Pit	^{nanno} sann Other nan Pits	En and and and and and and and and and an	. Chalk Pit, Cla ′ or Quarry	ay Pit	ີ ຈິດີ Gravel Pit		Gra∨el Pit		Refuse tip or slag heap
C Quarry	🥋 Shingle	Orchard		Sand Pit		 Clisused Pit ✓ or Quarry 		Rock		Rock (scattered)
م م م م م م م م م م م م م م	Reeds	Marsh		Refuse or Slag Heap		Lake, Loch or Pond		Boulders	00 00	Boulders (scattered)
A 251 54 64 44 64 64 64 64 64 64 64 64 64 64 64		203 x.07 325 207 218 497 208		Dunes	° 0 0	o Boulders		Shingle	Mud	Mud
Mixed Wood E	eciduous E	Brushwood	* * *	Coniferous Trees		⊖ Non-Coniferou Trees		Sand		Sand Pit
			ቀ ቀ	Orchard β	∩_ Scrub	אן Coppice	TTTTTTT	Slopes	لللللللللل	Top of cliff Underground
Fir	Furze Ro	ough Pasture	ਜ ਜ ਜ	Bracken	Heath	, , , , , , Rough Grassla	nd	_ General detail – O∨erhead detail		detail Narrow gauge railway
Arrow denotes		gonometrical ation	<u></u>	Marsh 🕠	V∕∕∕, Reeds	<u>→</u> _չ Saltings		Multi-track railway		Single track railway
🕂 Site of Antiquit	es 🛧 Ber	nch Mark		Building	Direction of Flow of	of Water	-·•	County boundary (England only) District, Unitary,	••••	Ci∨il, parish o community boundary
Pump, Guide F Signal Post • 285 Surface Level		ell, Spring, undary Post	**	Glasshouse	× **	Sand		Metropolitan, London Borough boundary		Constituency boundary
Sketched Contour	Instrumental Contour			Sloping Masonry	Pylon — — — — / Pole	– – Electricity Transmission Line	۵ ^۵ **	Area of wooded vegetation	۵۵ ۵۵	Non-conifero trees Coniferous
Main Roads	Minor Roads	Fenced Un-Fenced	Cutting	Eml	bankment	- — Standard Gaug	e *	trees (scattered)	** **	
Sunken Ro	and and the set of the	Raised Road	·l	J //		···· Multiple Track ⊣⊨ Standard Gaug	*	trees (scattered)	<u>ب</u>	tree Coppice
Road over Railway		Railway o∨er Ri∨er	Road ' ''[Under	''' Road // Over	Level \\ Foo Crossing Bridg			Orchard Rough	ци ш 11	or Osiers
Railway ov Road	۳۴	Level Crossing	-++	+ + + +	+ + + +	──+ Narrow Gauge	പ് <i>പ</i>	Grassland Scrub		Heath Marsh, Salt
Road over	nal	Road o∨er Stream			ical County ative County, County of City	y Borough	0o_	Water feature	-3 <u>₩</u> /L ←	Marsh or Re
Road over		Cubam		Municipal Burgh or D	Borough, Urban or I District Council Burgh or County Co	·	MHW(S)	Mean high	< MLW(S)	Mean low
// Stream	ndary (Geographical))		Shown only Civil Parisl	when not coincident wi h		+-	water (springs)	-••-	water (spring Electricity transmission
_	i∨il Parish Boundary		BP, BS	Boundary Post or St	one Pol Sta	Police Station	←	(where shown) Bench mark		(with poles) Triangulatior
	∨e County & Ci∨il Par	-	Ch	Church Club House	PO PC	Post Office Public Convenience	BM 123.45 m	(where shown) Point feature	Δ	station Pylon, flare s
Co. Boro. Bdy.	ough Boundary (Engla gh Boundary (Scotlan		FB	Fire Engine Station Foot Bridge	PH SB	Public House Signal Box		(e.g. Guide Post or Mile Stone)	\boxtimes	or lighting to
County Bur		,	Fn	Fountain	Spr	Spring	•‡•	Site of (antiquity)		Glasshouse
Co. Burgh Bdy. ^y	t Boundary		GP	Guide Post Mile Post	ТСВ ТСР	Telephone Call Box Telephone Call Post	•••	one of (antiquity)		Olassilouse

rps

Historical Mapping & Photography included:

Mapping Type	Scale	Date	Pg
Ayrshire	1:10,560	1857 - 1858	2
Argyllshire	1:10,560	1869	3
Argyllshire	1:10,560	1897	4
Ayrshire	1:10,560	1897	5
Ayrshire	1:10,560	1911 - 1912	6
Argyllshire	1:10,560	1938	7
Ordnance Survey Plan	1:10,000	1958	8
Ordnance Survey Plan	1:10,000	1964	9
Ordnance Survey Plan	1:10,000	1980	10
10K Raster Mapping	1:10,000	2001	11
Street View	Variable		12

Historical Map - Slice D

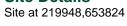


Order Details

Order Number: Customer Ref: National Grid Reference: 221240, 654190 Slice: Site Area (Ha): Search Buffer (m):

287571652_1_1 JER9266 D 54.89 1000

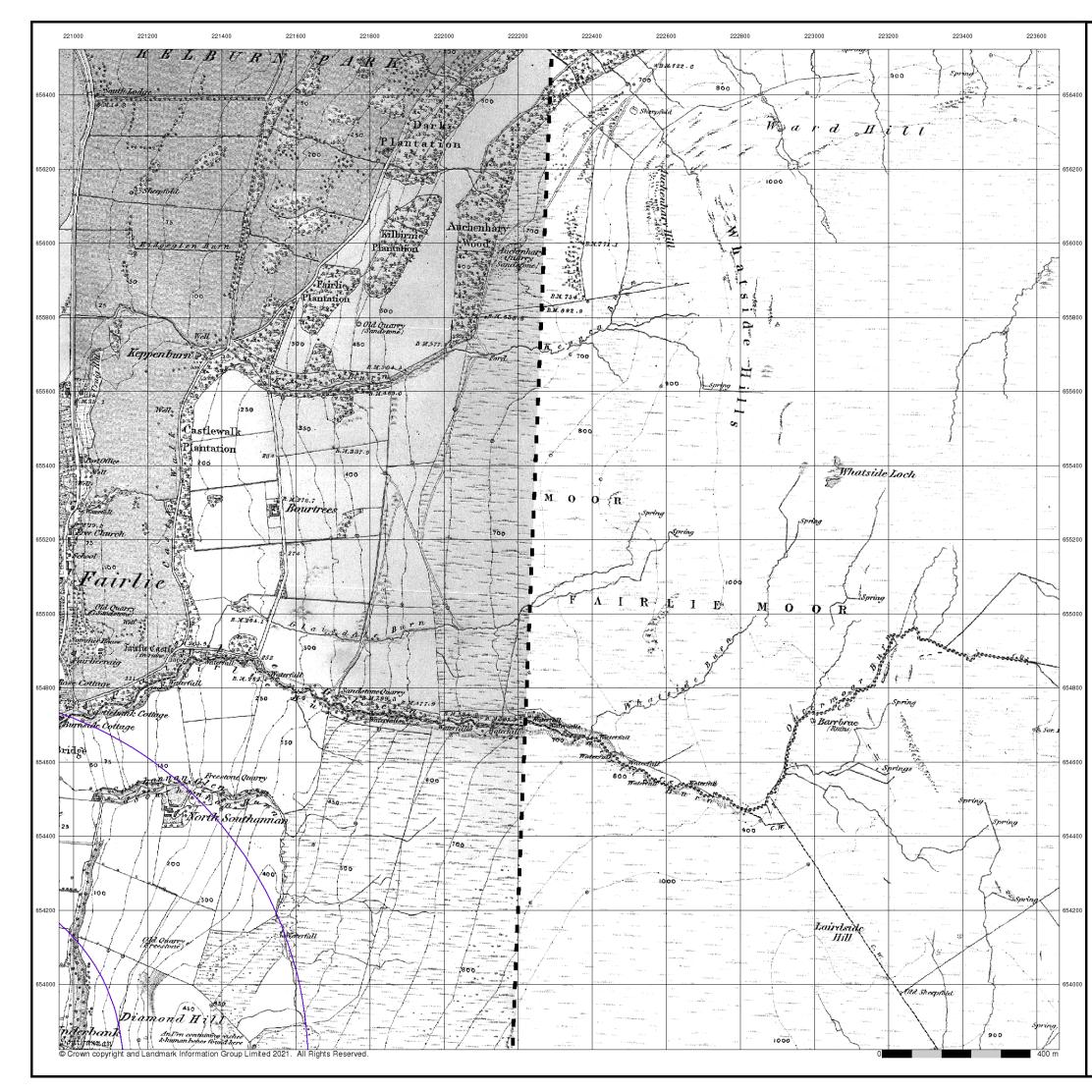






0844 844 9952 0844 844 9951 www.envirocheck.co.uk

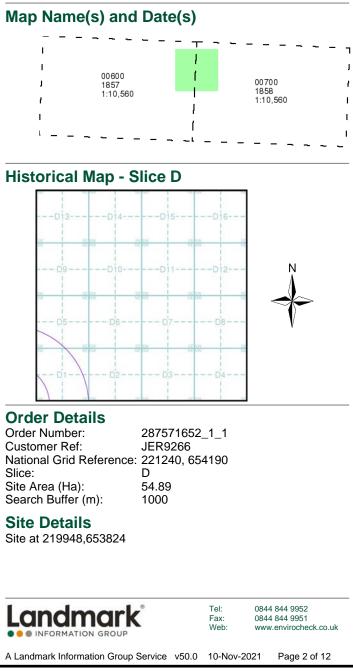
Tel: Fax: Web:





Ayrshire Published 1857 - 1858 Source map scale - 1:10,560

The historical maps shown were reproduced from maps predominantly held at the scale adopted for England, Wales and Scotland in the 1840's. In 1854 the 1:2,500 scale was adopted for mapping urban areas; these maps were used to update the 1:10,560 maps. The published date given therefore is often some years later than the surveyed date. Before 1938, all OS maps were based on the Cassini Projection, with independent surveys of a single county or group of counties, giving rise to significant inaccuracies in outlying areas. In the late 1940's, a Provisional Edition was produced, which updated the 1:10,560 mapping from a number of sources. The maps appear unfinished - with all military camps and other strategic sites removed. These maps were initially overprinted with the National Grid. In 1970, the first 1:10,000 maps were produced using the Transverse Mercator Projection. The revision process continued until recently, with new editions appearing every 10 years or so for urban areas.




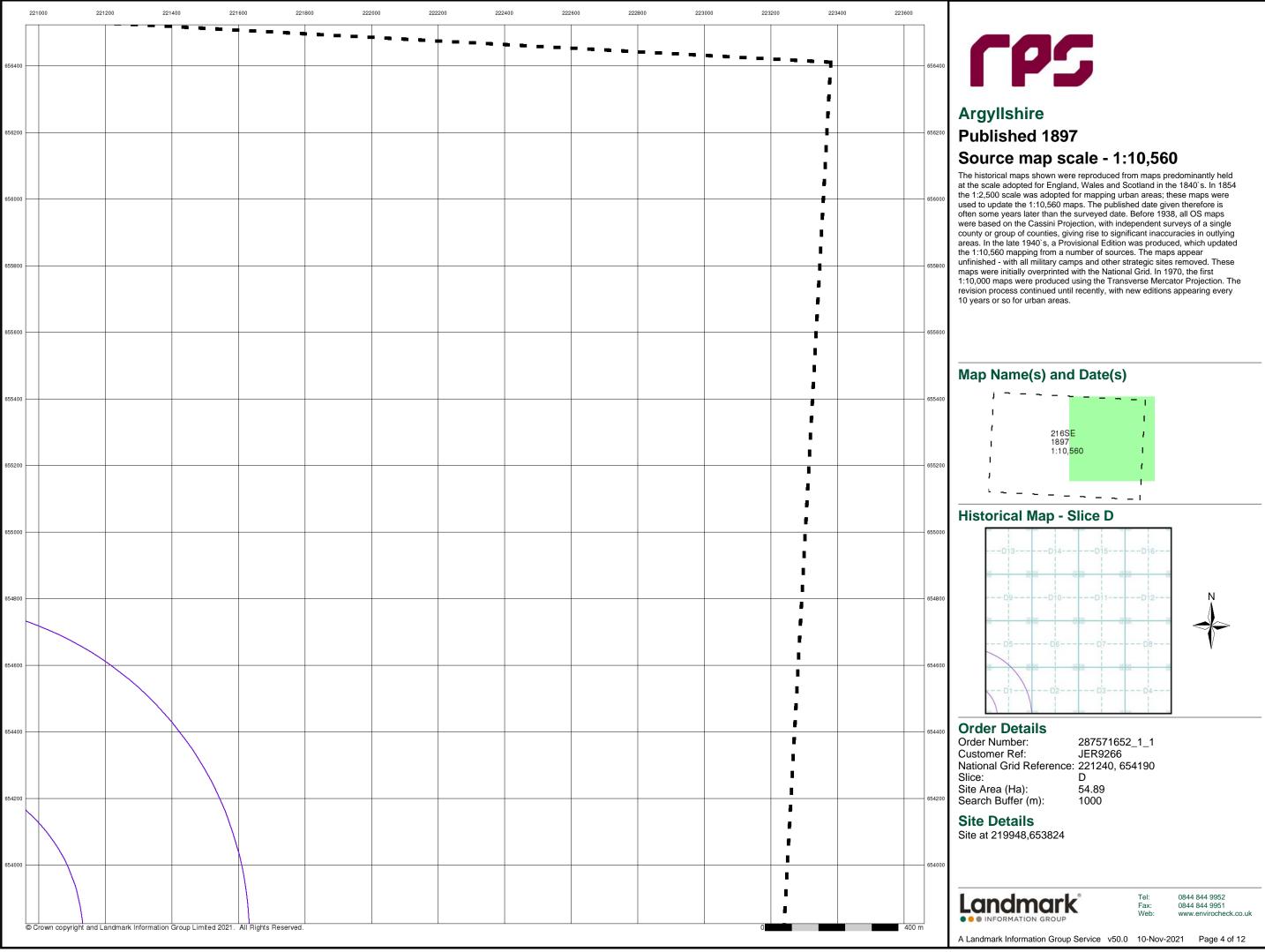
	221000	2212	200 22	1400 221	600 221	800 222	000 222	2200 22	2400 22	2600 22:	2800 223	000 2	223200 22:	3400 223	3600
	6 + 0 + 6				-										
65620	er Wark														656400
65600	C L Mai						- - - -								656000
65580	10														655800
65560	10	<u>``</u>				**,	си 			l.					655600
65540	10									÷	· · · · · · · · · · · · · · · · · · ·				655400
65520	10						•	· · · · · · · · · · · · · · · · · · ·		•					655200
65500	10								х 	•					655000
65480	10														654800
65460	10														654600
65440	10														654400
65420	10	•													654200
65400															654000
	© Crown c	copyright and La	andmark Information	Group Limited 2021.	All Rights Reserved.							0			400 m



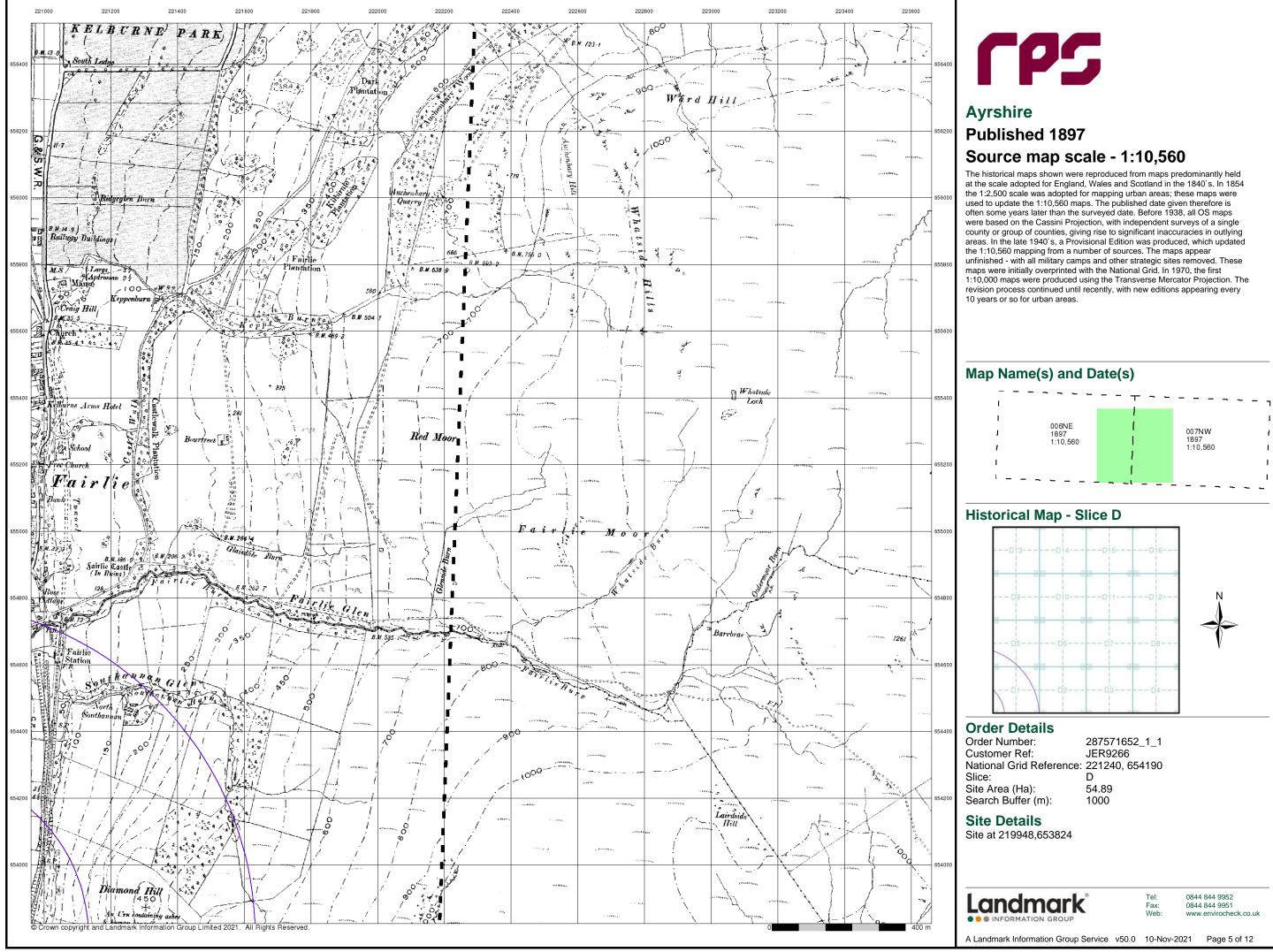
Argyllshire Published 1869 Source map scale - 1:10,560

The historical maps shown were reproduced from maps predominantly held at the scale adopted for England, Wales and Scotland in the 1840's. In 1854 the 1:2,500 scale was adopted for mapping urban areas; these maps were used to update the 1:10,560 maps. The published date given therefore is often some years later than the surveyed date. Before 1938, all OS maps were based on the Cassini Projection, with independent surveys of a single county or group of counties, giving rise to significant inaccuracies in outlying areas. In the late 1940's, a Provisional Edition was produced, which updated the 1:10,560 mapping from a number of sources. The maps appear unfinished - with all military camps and other strategic sites removed. These maps were initially overprinted with the National Grid. In 1970, the first 1:10,000 maps were produced until recently, with new editions appearing every 10 years or so for urban areas.

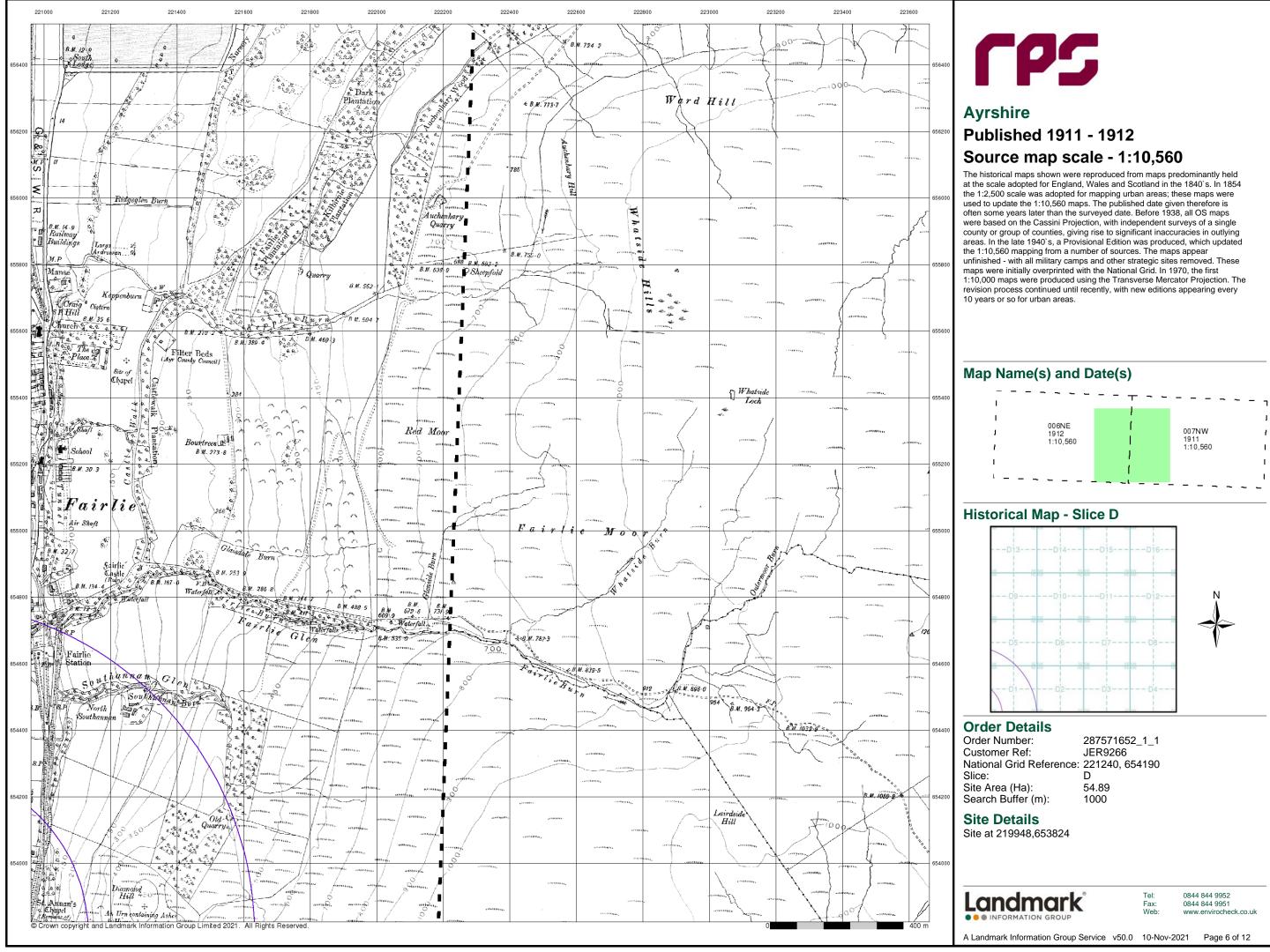




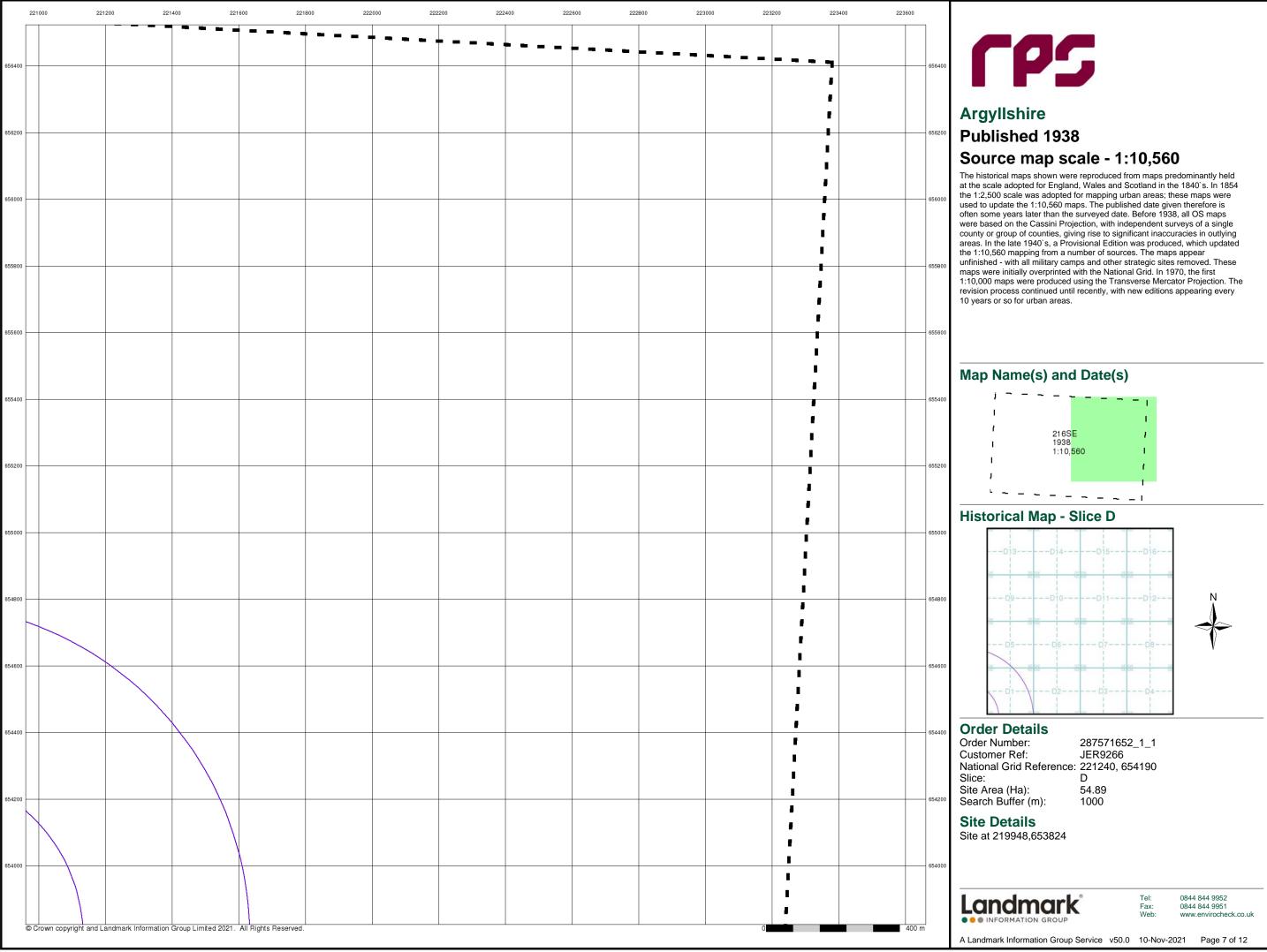




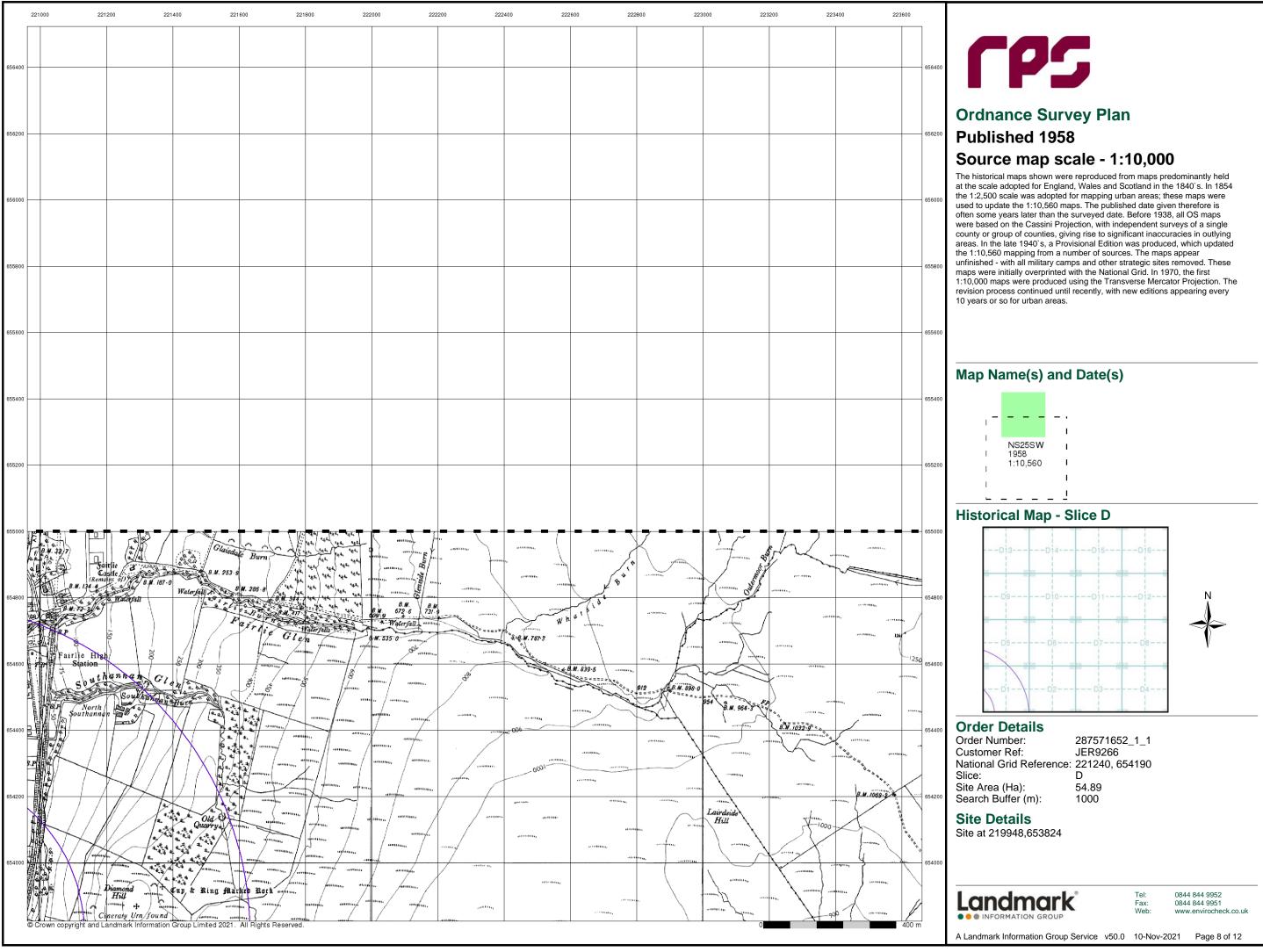




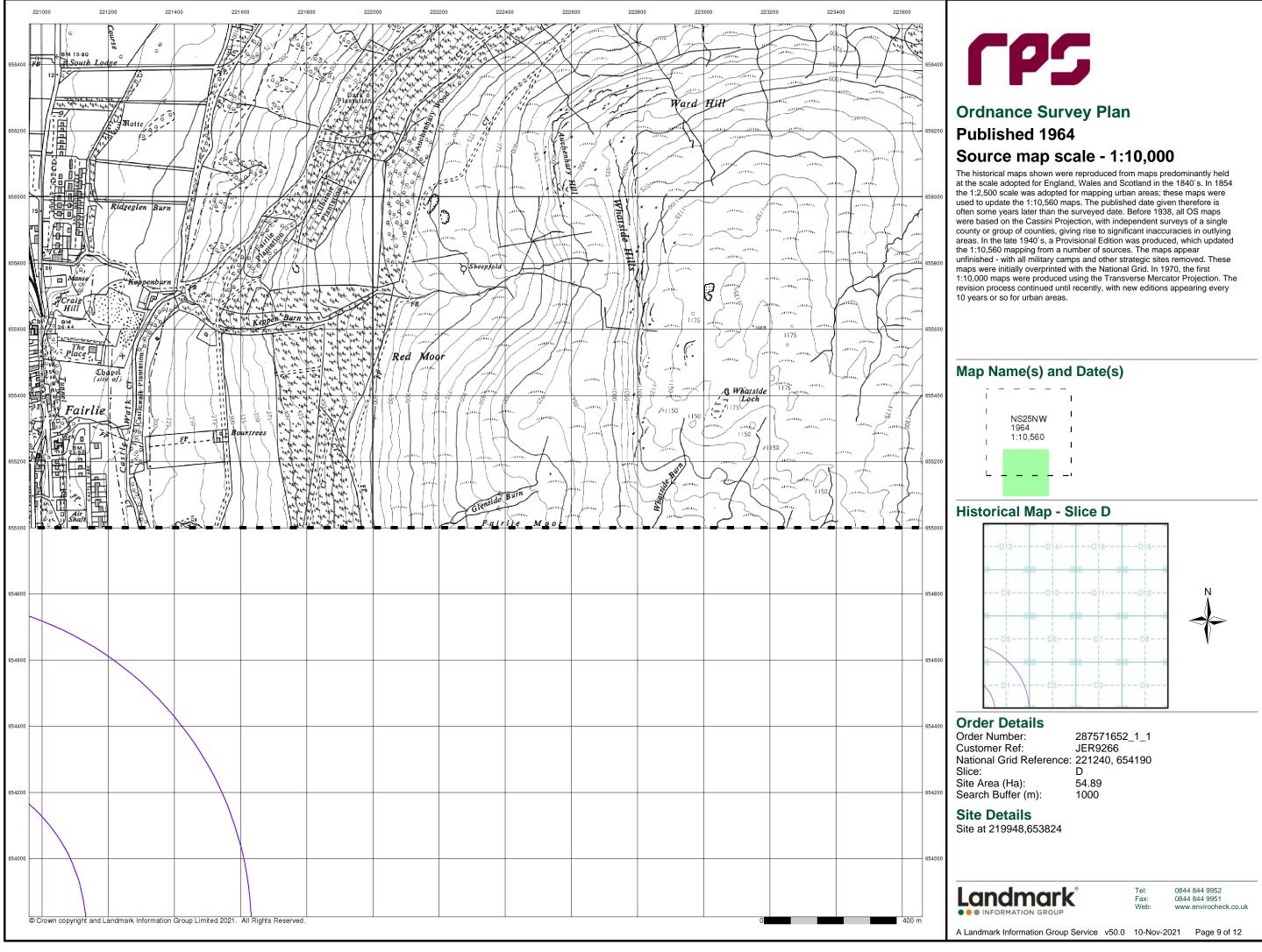




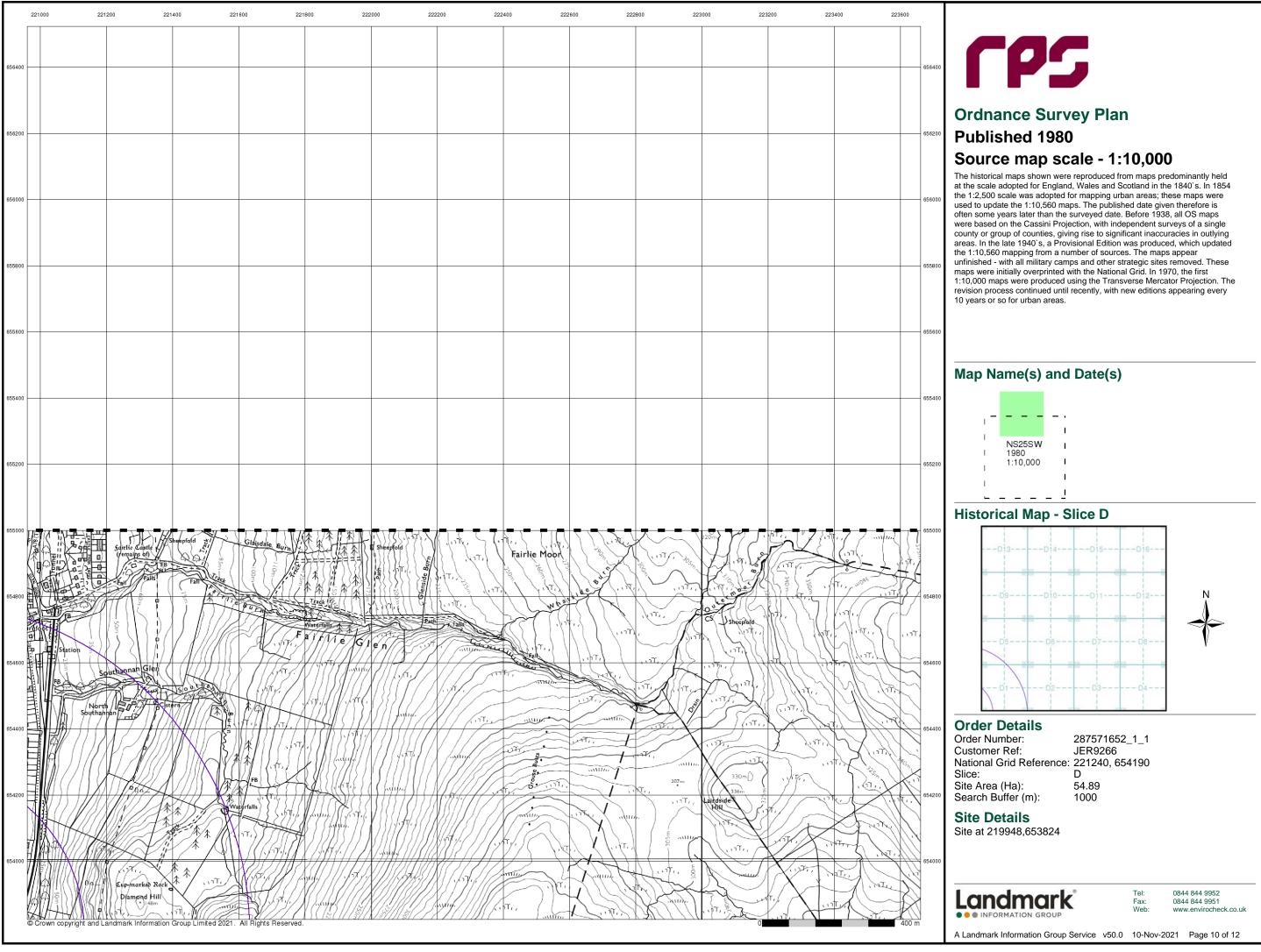




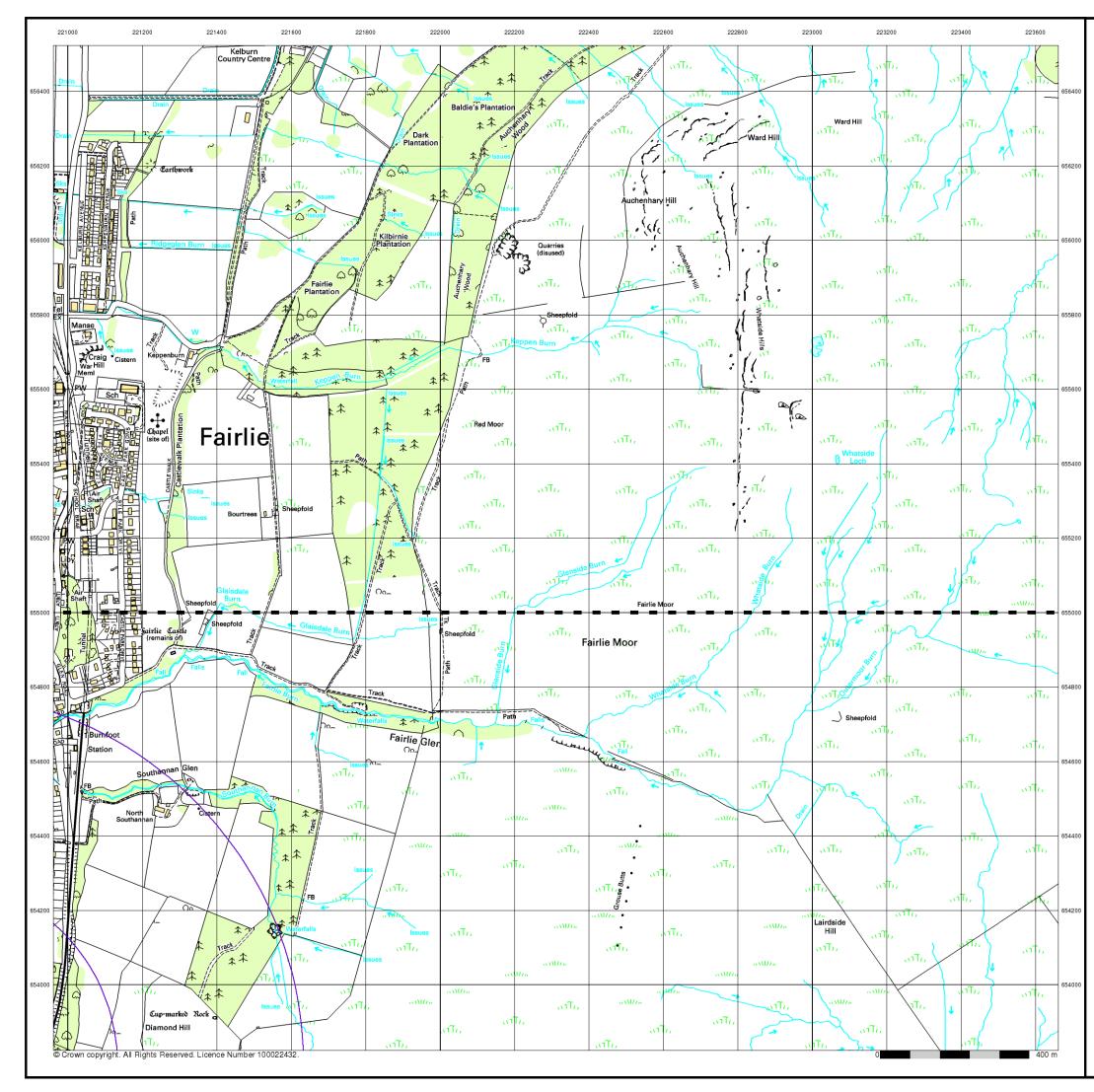














10k Raster Mapping

Published 2001

Source map scale - 1:10,000

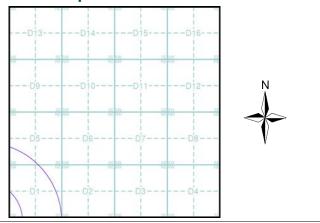
The historical maps shown were produced from the Ordnance Survey's 1:10,000 colour raster mapping. These maps are derived from Landplan which replaced the old 1:10,000 maps originally published in 1970. The data is highly detailed showing buildings, fences and field boundaries as well as all roads, tracks and paths. Road names are also included together with the relevant road number and classification. Boundary information depiction includes county, unitary authority, district, civil parish and constituency.

Map Name(s) and Date(s)

NS25NW I 2001 1:10,000 ____ NS25SW I 2001 1:10,000

Historical Map - Slice D

1



Order Details

Order Number: Customer Ref: National Grid Reference: 221240, 654190 Slice: Site Area (Ha): Search Buffer (m):

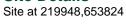
287571652_1_1 JER9266 D 54.89 1000

Tel:

Fax:

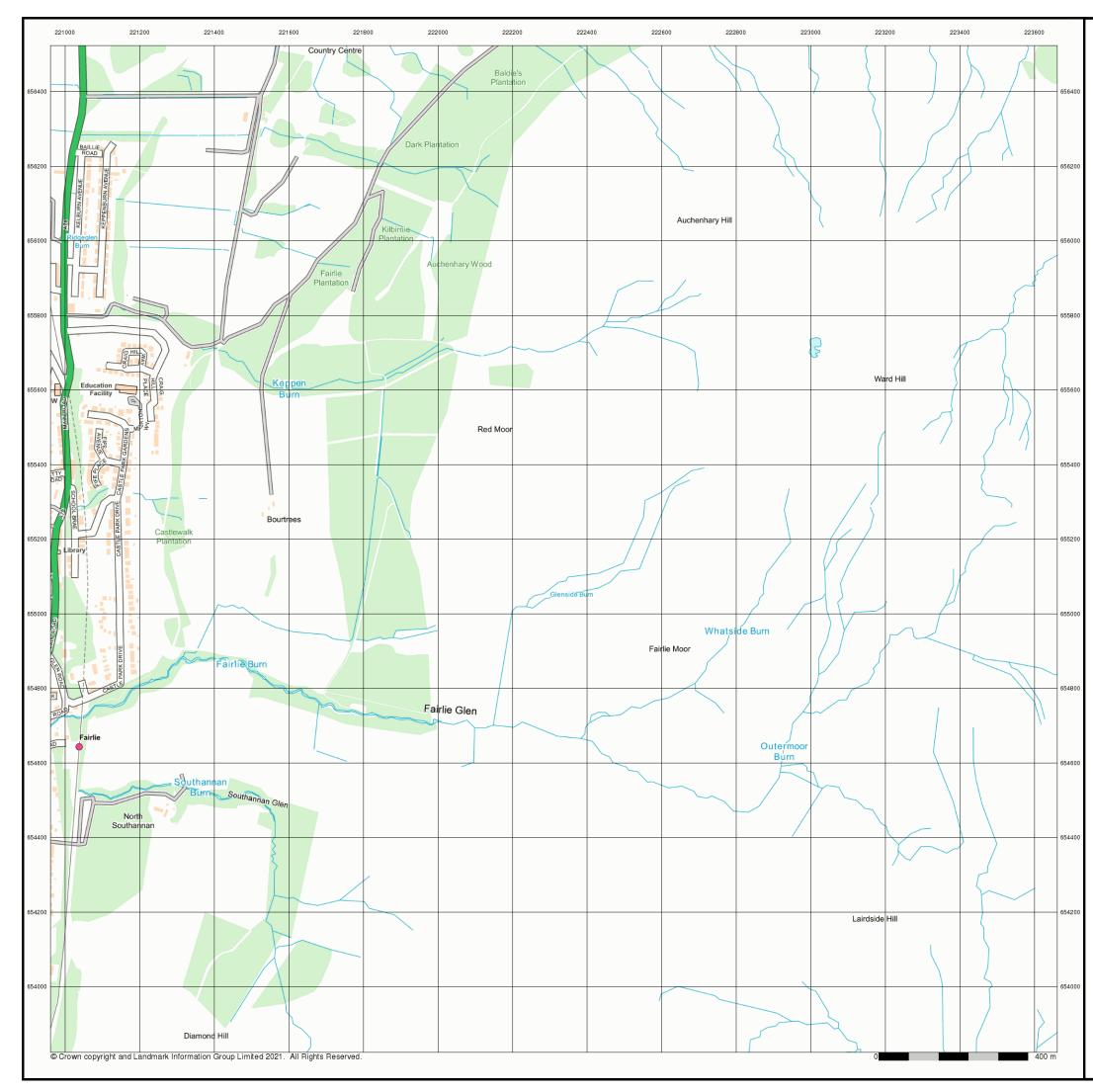
Web:

Site Details





0844 844 9952 0844 844 9951 www.envirocheck.co.uk





Street View

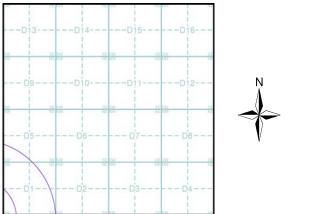
Published 2021

Source map scale - 1:10,000

Street View is a street-level map for the whole of Great Britain produced by the Ordnance Survey. These maps are provided at a nominal scale of 1:10,000

Map Name(s) and Date(s)

Street View Map - Slice D



Order Details

Order Number: Customer Ref: National Grid Reference: 221240, 654190 Slice: Site Area (Ha): Search Buffer (m):

287571652_1_1 JER9266 D 54.89 1000





0844 844 9952 0844 844 9951 www.envirocheck.co.uk

Tel: Fax: Web: